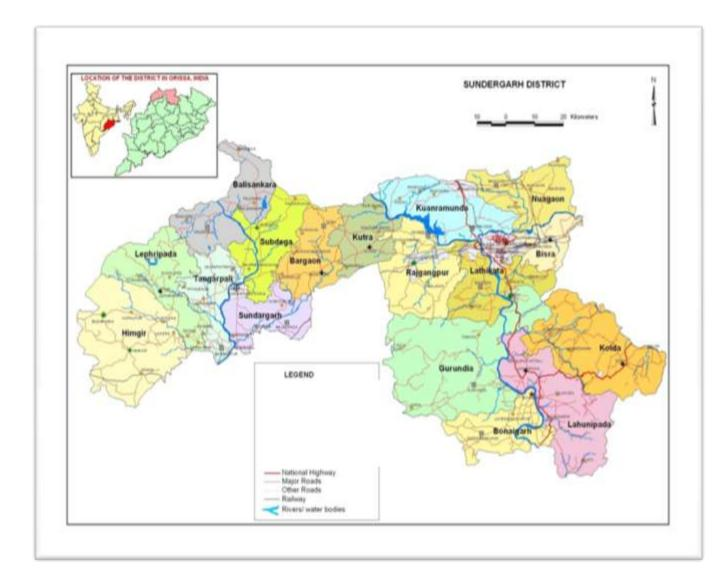
# Sundargarh District Disaster Management Plan 2016

Prepared By: District Administration, Sundargarh



# CHAPTER – I

#### DISTRICT DISASTER MANAGEMENT PLAN

#### 1.1 WHY IS IT:

Multi-hazard disaster management plan is to help the district administration in effectively managing any disaster that is likely to be faced by the district of Sundargarh.

Precise actions, procedures and responsibilities have to be laid down well in advance in order to ensure timely response in case of any disaster. Therefore a mechanism that takes into account multiple hazards and basic preparedness has to be articulated in the form of Quick Response Teams, Quick Assessment Teams, Reporting Procedures, Checklist and Handbooks. The mechanism also lays down crucial parameters requirements and organizational composition of Emergency operations centres and incident command systems.

#### 1.2 OBJECTIVE:

To reduce sustainably the disaster risk of this multi disaster prone district of Sundargarh to minimize the loss of life, property and livelihood during and after any disaster with proper plan to identify all common elements of response. This acts as a base plan or a generic / modular plan for all response activities. It provides a frame work around which other agencies and departments can outline their own activities for disaster response.

The District Disaster Management Plan (DDMP) has been envisaged as a preparedness plan whereby the receipts of a signal of an impending disaster would simultaneously energies and activate the mechanism for response and mitigation without loss of crucial time. This would be entailing all the participating managers to know in advance the task assigned to them and the manner of response. Identification of available resources including man power, materials, equipments and adequate delegation of financial and administrative powers are prerequisites for successful operation of the DDMP.

The DDMP is in essence, the Standard Operating Procedure (SOP) in which the implementation of efforts on ground is well laid down. Importance has been given to activities such as evacuation, search and rescue, temporary shelter, food, drinking water, clothing, health and sanitation. Communications accessibility and public information, that are important components of disaster management, would follow on the activation of the

3

DDMP. These activities are common to all types of disasters and require supervision and preparation of action/sub action plans by each specified authorities. Each group/sub group have been requested to work out the DDMP mechanism to their relevant.

#### The DDMP requires the disaster managers to:

- □ Evolve an effective signal/warning mechanism
- □ Identify activities/sub activities under each activity/level of activity
- □ Specify authorities for each level of activity / sub activity
- Determine the response time for each activity
- Workout individual plans of each specified authority to achieve activation as per the response time.
- □ Have quick response terms for each specified authority
- □ Have alternative plans and contingency measures
- Provide appropriate administrative and financial delegation to make the response mechanism functional & viable
- □ Undergo preparedness mock drills.

## 1.3 DISASTERS:

**Types of Disasters:** 

Common Natural Disasters	Manmade Disasters
Flood	Chemical Hazards
Cyclone	Fire- Hazards
Drought	Communal riots
Heat-Wave(Sunstroke)	Road/Railway accidents
Earthquake	Strike/Rasta Roko
Lightning	Forest-fire
Hail storm/Whirl wind	
Pest attack	
Cloudburst	
Tsunami	
Avalanche	]

## 1.4 WHO FORMULATES AND CARRIES OUT THE PLAN:

The Disaster Management Plan is formulated starting from the village level up to the district level. The plan clearly indicates the role and responsibility of each player of the team. The Collector in the district level, Sub-Collector in the Sub divisional level and BDO in the Block level are the heads the team. The Executive Officer/Sarpanch is the key player at the Gram Panchayat level.

## **1.5 DISTRICT DISASTER MANAGEMENT AUTHORITY**

SI.No	Designation	Tel. Numbers		
		STD-06622(Sundargarh)		
		S	TD-0661(Rou	rkela)
			Office	Residence
1	Collector	Chairman	272265	27225
2	President, Zilla Parishad	Co-Chairman		273874
3	Supdt. of Police, Sundargarh	Member	273324	273538
4	Supdt. of Police, Rourkela	Member	2500020	2641008
5	C.D.M.O., Sundargarh	Member	272201	272244
6	E.E, Irrigation, Sundargarh	Member	272332	272333
7	ADM, Sundargarh	Chief Executive	273889	273257
		Officer		
8	ADM, Rourkela	Member	2500239	2500182
9	PD,DRDA, Sundargarh	Member	273873	273872
10	E.E., R.D., Sundargarh	Member	272280	272480
11	E.E., R.&B, Sundargarh	Member	272230	273801
12	E.E., R.&B, Rourkela	Member	2500627	2512965
13	Dy. Director, Agriculture,	Member	273861	273017
	Sundargarh			

## **1.6 OVERVIEW OF THE DISTRICT:**

#### Location:

Sundargarh District created on 1<sup>st</sup> January 1948 with a geographical area of 9,712 sq km is situated between 21<sup>o</sup>35' and 22<sup>o</sup> 32' AND 85 22' East longitude. The District is boarded on north by Ranchi District of Jharkhand and on west and North-West by Raigarh District of Chhattisgarh. On the south and south-east Sambalpur, Deogarh and Angul District of Odisha are located. The eastern side is bounded by the Keonjhar District of Odisha and Singhbhum District of Jharkhand.

The topology of the District is undulating broken by rugged hill ranges and torrential hill streams and rivers. The district is consisting of widely dissimilar tracts of expansive and fairly open country dotted with tree clad isolated peaks, vast inaccessible forest, extensive river valley and mountain terrain. River IB and Brahmani controls the slop of the district, which is generally in form of north to south.

Geographical	Area	9712 sq km	
Details	(sq km)		
Administrative	Parliamentary	1	02-Sundargarh (ST)
Units	Constituency		
	Assembly	7	08-Talsara(ST)/ 09-Sundargarh(ST)/
	Constituency		10-Biramitrapur(ST)/ 11-Raghunathpali(SC)/
			12-Rourkela 13-Rajgangpur(ST)/ 14-Bonai(ST)
	Sub Division	3	1. Sundargarh 2.Panposh 3.Bonai
	Tehasil	18	1.Sundargarh 2. Hemgir 3. Lephripara 4. Tangerpali
			5. Balisankra 6. Subdega 7. Bargaon 8. Kutra
			9. Rajgangpur 10. Kuanrmunda 11. Biramitrapur
			12. Rourkela 13. Bisra 14. Lathikata 15. Lahunipara
			16. Bonai 17. Gurundua 18. Koira
	No. Of R.I.	112 no.	
	circle		

#### **Administrative Setup**

C.D. Block	17	1.Sundargarh 2. Hemgir 3. Lephripara 4. Tangerpali				
		5. Balisankra	6. Subdega 7. Bargaon 8. Kutra			
		9. Rajgangpur	<sup>-</sup> 10. Kuanrmunda 11. Nuagaon			
		12. Bisra 13. I	_athikata 14. Lahunipara			
		15. Bonai 16.	15. Bonai 16. Gurundua 17. Koira			
ICDS project	21	Balisankara /	Balisankara / Baragaon / Bisra / Bonai/ Gurundia			
		/Hemgir / Ku	armunda /Kutra/Lahunipara/ Lathikata			
		Lephripara /Nuagaon / Rargangpur/ S				
		Sundargarh /	Tangarpali / Koira/ Biramitrapur(U)/			
		Rourkela Civil	(U) ∕ Rourkela Industrial(U)			
		∕ Rourkela City(U)				
Municipalities	4	1.Sundargarh 2. Rajgangpur 3. Biramitrapur				
		4. Rourkela Municipal Corporation				
NAC	0					
Gram	262					
Panchayat						
Police Station	36	Sundargarh	Town/Sadar/Rajgangpur/Talsara/			
		Police	Hemgir/Bhasma/ Bargaon/ Kutra/			
		district	Lephripara/Dharuadihi/Kinjirkela/			
			Biramitrapur/Hatibari/ Raiboga			
		Rourkela Police	Mahila S P/ Tangarpali/ Sector-15/			
		district	Sector-3/Sector-7/Sector19/			
			Chhend/ Jhirpani/ Lathikata/			
			Plantside/ Uditnagar/ Raghunathpal/			
			Bandomunda/ Bisra/ Brahmanitarang			
			Mahulpada/Bonai/Lahunipara/			
			K-Bolang/Gurundia/Tikayatpali/Koira			
Fire Station	13	A.F.O Rourkela	- 05			
	A.F.O Sundargarh		h - 08			
No. Of Villages	1792					
No. of house hold	476142					

#### SUNDARGARH DISTRICT AT A GLANCE:

1.	Geographical area	9712
2.	Population (2011 census)	20,93,437
	Male	1061147
	Female	1032290
	Rural	1355340
	Urban	738097
	S.C.	191660
	S.T.	1062349
	Others	839428
	Density	216 person per sq km

#### 2. LITERACY PERCENTAGE

Male	750147
Female	592175
TOTAL	1342322

#### 3. EDUCATIONAL INSTITUTION

(a) No. of Primary School		: 802
(b) No. of M.E. School		: 790
(c) No. of U.P. School		: 955
(d) No. of High School		: 467
(e) No. of Govt. Aided Colleges	:	32

#### 4. Area and Administrative Division:

#### **Road Network**

National Highway:	105 km
State Highway:	218,610 km
Major District roads:	295,804km
Other District roads:	527,783 km

#### Railway:

#### Name of the Railway Stations in the District:

Rourkela	Rajgangpur	Bisra
Bondomunda	Hemgir	Kansbahal
Panposh	Jamga	Bhalulata

Chandiposh	Kalunga	Kuarmunda
Tangarmunda	Bimlagarh	Sonakhan
Biramitrapur	Daghora	Lathikata

#### 1.7 Demographic Details:

Sundargarh district has a total population of 20,93,437 consisting of 10,61,147 males, 10,32,290 females as recorded by 2011 census. The population density stands at 216 per sq. km.

#### **Rural Population:**

The total rural population of the district is 14,68,162 out of which 1,25,411 belong to SC 9,55,344- belongs to ST and 3,87,407 belongs to others .

SL,	Name of block	Total	SC	ST	Others
NO		population			
1	Hemgir	84559	12258	38312	33989
2	Lephripara	78808	10342	46418	22048
3	Tangarpali	64374	9701	34369	20304
4	Balisankara	85690	7536	57427	20727
5	Subdega	64254	5322	45332	13600
6	Sundargarh	70911	10198	37392	23321
7	Bargaon	71242	5879	46292	19071
8	Kutra	80470	5731	62040	12699
9	Kuarmunda	106913	6257	82264	18392
10	Nuagaon	106156	7821	70233	28102
11	Bisra	90185	5075	45846	39264
12	Lathikata	146312	9013	85181	52118
13	Rajgangpur	105065	5939	85116	14010
14	Gurundia	66988	3698	53195	10095
15	Bonai	69891	8740	37448	23703
16	Lahunipara	99526	6426	67541	25559
17	koida	86818	5475	60938	20405
18	Total	14,68,162	1,25,411	9,55,344	3,87,407

#### **Urban Population:**

The total urban population lives in five urban areas namely Sundargarh (M), Rajgangpur (M), Biramitrapur(M) and Rourkela corporation. Total population is 612878 out of which 69211 belong to SC and 124096 belong to ST category and 419544 are others.

SL.	Name of ULB	Total	SC	ST	Others
NO		population			
1	Sundargarh (M)	45036	4274	9947	30788
2	Rajgangpur (M)	51362	4278	12344	34740
3	Biramitrapur	33442	5599	12382	15461
4	Rourkela	483878	55060	89423	338555
	Total	612878	69211	124096	419544

#### **B.** Topographical Details:

#### 2.1 Climate and Rainfall:

SI.No	Month	Normal Rainfall	Actual Rainfall	Actual Rainfall	Actual Rainfall
		(in mm)	(in mm) 2013	(in mm)	(in mm) 2015
				2014	
1	January	15.1	13.29	6.18	13.39
2	February	24.9	2.16	34.05	0.00
3	March	16.0	2.54	29.94	7.18
4	April	16.0	50.02	1.18	31.99
5	Мау	40.0	15.85	61.36	30.24
6	June	237.0	177.87	111.38	167.37
7	July	386.4	417.85	442.92	475.95
8	August	393.9	363.59	416.60	369.76
9	September	211.5	195.85	200.65	146.50
10	October	67.7	211.51	27.91	12.49
11	November	8.7	0.00	0.00	0.00
12	December	4.2	0.00	0.00	12.45
	Total	1422.4	1450.52	1332.17	1267.58

## 2.2 Rain Recording Stations:

Total No. of Rain Recording stations in the District: 18

SI. No	Location of the	Tel. No of Rain
	Rain Recording Stations	Recording Stations
1	Circuit house	06622-272233
2	Hemgir	06621-287123
3	Lephripara	06621-284523
4	Tangarpali	06622-282336
5	Sundargarh	06622-272340
6	Subdega	06622-280036
7	Balisankara	06622-236524
8	Bargaon	06624-246124
9	Kutra	06624-245022
10	Rajgangpur	06624-220312
11	Kuarmunda	0661-2618366
12	Nuagaon	0661-2614262
13	Bisra	0661-2612133
14	Lathikata	0661-2616505
15	Gurundia	06626-242011
16	Bonaigarh	06626-244430
17	Lahunipara	06625-232231
18	koira	06625-235026

# 2.3 Month wise Highest and Lowest Temperature recorded in Last year in the

#### District: -

SI. No	Month	2015	
		Max (C <sup>0</sup> )	Min (C <sup>0</sup> )
1	March	41	30
2	April	42	31
3	Мау	45	31
4	June	44	28

## 2.4 Geographical Area (in Hect.):

SI.No	Name of the	Agric	ultural Land	(ha)	Total	No. of Farmers
	Block	High	Medium	Low	area	Family
1	Hemgiri	10887	5604	2833	19324	8283
2	Lephripada	8908	4263	3003	16174	8351
3	Tangarpali	8800	6027	2424	17251	8064
4	Sundargarh	8529	7906	2741	19176	8172
5	Subdega	6810	4526	5271	16607	7096
6	Balishankara	8548	4074	5796	18418	10963
7	Bargaon	7750	5234	3330	16314	7731
8	Kutra	10367	6281	2785	19433	8636
9	Rajgangpur	12342	3583	2940	18865	8976
10	Lathikata	11025	10690	2980	24695	9260
11	Kuarmunda	11966	6755	3798	22519	12689
12	Nuagaon	20176	3856	3448	27480	12055
13	Bisra	6526	1057	1781	9364	5211
14	Bonai	7476	6621	2991	17088	4001
15	Lahunipada	9970	6520	2754	19244	10434
16	Koida	6665	4594	3010	14269	6853
17	Gurundia	6255	7409	3115	16779	21332
	Total	163000	95000	55000	313000	145739

## 2.5 Drinking Water Sources:

Name of the Block	Total nos of Tube	Tube well		
	well existing	Functional	Defunct	
Balisankara	1464	1449	15	
Bargain	1507	1507	0	
Hemgir	1276	1223	53	
Kutra	1515	1511	4	
Lephripara	1305	1301	4	
Rajgangpur	1260	1242	18	
Subdega	1163	1163	0	
Sundargarh	1360	1360	0	
Tangarpali	1139	1124	15	
Bisra	1214	1191	23	
Bonai	1209	1183	26	
Gurundia	1416	1394	22	
koida	1040	1009	31	
kuarmunda	1806	1777	29	
lahunipara	1486	1459	27	
lathikata	1826	1803	23	
Nuagaon	1166	1135	31	
Total	23152	22831	321	

Name of the Block	Total nos of PWS	Fully function	Partly function
	Installed		
Balisankara	25	22	3
Bargaon	28	26	2
Hemgir	36	26	10
Kutra	27	21	6
Lephripara	27	19	8
Rajgangpur	17	11	6
Subdega	19	16	3
Sundargarh	43	37	6
Tangarpali	40	29	11
Bisra	46	46	0
Bonai	25	25	0
Gurundia	15	15	0
Koida	13	13	0
Kuarmunda	23	23	0
Lahunipara	23	23	0
Lathikata	33	33	0
Nuagaon	13	13	0
Total	453	398	55

#### 2.5(ii) BLOCK WISE EXISTING OF PWS SCHEMES UNDER RWS&S OF SUNDARGARH DISTRICT

#### .2.6 IRRIGATION

SI. No.	Irrigations	No. of Projects
1	Major	NIL
2.	Medium	04
3.	Minor	101
4	Total	105

Major Crops: - Paddy, Mung, Black gram, Arhar, Mustard, Groundnut and Til

## 2.6(I) Minor Irrigation Projects:

	Total	101	16248.44	692.35
16	Lahunipara	9	4018.94	119.81
15	Koida	1	582.00	300.00
14	Bonai	12	1008.43	40.39
13	Gurundia	2	60.71	-
12	Lathikata	3	93.53	-
11	Bisra	2	627.60	8.29
10	Kuanrmunda	2	456.47	23.08
9	Rajgangpur	3	139.09	-
8	Kutra	5	300.28	15.30
7	Bargaon	12	1097.30	68.61
6	Tangarpali	7	1758.43	13.94
5	Lephripara	10	1353.43	53.53
4	Hemgir	8	673.33	36.7
3	Balisankara	5	2450.00	-
2	Subdega	6	386.70	-
1	Sundargarh	14	1242.20	12.7
No	the Block	MIP	Kharif	Rabi
SI.	Name of	No. of	Certified ayacu	ut Area in Ha.

#### 2.6 (II) Medium Irrigation Project

SI. No.	Name of the Irrigation project	Covered ayacut area
1	Sarphgarh	2747
2	Talsara	3580
3	Pitamahal	2654
4	Kansbahal	4218

#### **Resource Inventory/Capacity Analysis**

#### 3.1 Resource Inventory/ Capacity Analysis:

#### 3.1,1,Transportation and Communication;-

Different types of vehicles i.e tractor, tanker, Truck, JCB machine etc are to

be required during the period of natural disaster, which will be provided by the

Transport Department as and where require.

#### 3.1(2) DETAILS OFFIRE SERVICES WITH LIFE SAVING AND CLEANING & CUTING

#### EQUIPMENTS

S1.	Name of the	Area	Distance from	Contact no	Equipment available at
51. no.	fire station	coverage	BlockHeadquarter/	of the fire	different fire station
по.	The station	coverage	-	officer	different file station
	Constants and	Corrections and	municipality		We die gewone 02 gee
1.	Sundargarh	Sundargarh	01 KM	9937476209	Wadia pump=02 nos
		sadar			Elect.saw=01 nos
					Mechanical saw=03 n0s
					O.B.M=01 nos
					Aska light=02 nos
					Life jacket=06 nos
					Life bouy=04 nos
					V.H.F=01 Set
2.	Lephripara	Lephripara	½ KM	9438487811	Wadia pump=01 nos
		block			Elect. Saw =01 nos
					Mechanical saw =01 nos
					Life jacket=04 nos
					Life bouy=02 nos
					V.H.F Set=01 nos
3.	Balisankara	Balisankara	1 ½ KM	9938209807	Pump=01 nos
		block			Elect saw=01 nos
					Mechanichal saw=01nos
					Life jacket=04 nos
					Life bouy=02 nos
					V.H.F Set=01 nos
4.	Tangarpali	Tangarpali	0 KM	8763203265	Pump=01 nos
	0 0 F	block			Mechanichal saw=01nos
					Life jacket=02 nos
					Life bouy=02 nos
					V.H.F Set= $01 \text{ nos}$
5.	Subdega	Subdega	1 ½ KM	9438666558	Pump=01 nos
	~ uo uo gu	block			Elect saw=01 nos
		olovia			Mechanichal saw=01nos
					Life jacket=02 nos
					Life bouy=02 nos
					V.H.F Set=01 nos
					v.11.1 Set-01 1108

6	Veed	IZ4- 11 1	00 1214	00/1100	025 December 02
6.	Kutra	Kutra block	02 KM	9861192	1
		and			Aska light=02 nos
		Rajgangpur			Mechanichal saw=01nos
		block			Life jacket=04 nos
		area			Life bouy=04 nos
					V.H.F Set=01 nos
7.	Hemgir	Hemgir	½ KM	9938516	102 Pump=01 nos
	_	block			Mechanichal saw=01nos
		area			Life jacket=02 nos
					Life bouy=02 nos
					V.H.F Set=01 nos
8.	Bargaon	Bargaon	02 KM	9438339	
0.	Dargaon	block	02 1001	7450557	Elect saw=01 nos
		area			Mechanichal saw=01nos
		aica			
					Life jacket=02 nos
					Life bouy=02 nos
					V.H.F Set=01 nos
0			D 11	0.407001.500	
9	Rourkela	Rourkela	Rourkela to	9437221520	8
		municipality	panposh-10 km		2. Life jacket-03 nos
		and sector	Rourkela to		3. Life bouy-07 n0s
		area	kuarmunda-20		4. Mechanical saw-02 nos
			km Dourhala ta		5. Crane – nil
			Rourkela to		6. Boat-01 nos
			nugaon Fs-30 km		
			Rourkela to		
			Bonai Fs-60 km		
			Rourkela to		
			Koida Fs-		
10	Panposh FS	Kalunga and	Do	7205257843	1. Ashka light-01nos
10	1 unposit 1 S	lathikata	20	1205251015	2. Life jacket-10 nos
		block			3. Life bouy-03 n0s
		01001			4. Mechanical saw-02 nos
					5. Crane –nil
					6. Boat-01 nos
11	Kuarmunda	Kuarmunda	Do	8093553354	1. Ashka light-nil
	FS	block			2. Life jacket-04 nos
					3. Life bouy-02 nos
					4. Mechanical saw-01 nos
					5. Crane –nil
					6. Boat-nil
12	Nuagaon FS	Nuagaon	Do	8895607998	1. Ashka light-nil
		block and			2. Life jacket-02 nos
		biramitrapur			3. Life bouy-02 nos
		municipality			4. Mechanical saw-01 nos
		1 5			5. Crane – nil
					6. Boat-nil
13	Bonai FS	Bonai block	Do	9437421781	1. Ashka light-02 nos
		Gurundia			2. Life jacket-04 nos
		block &			3. Life bouy-02 nos
		Lahunipara			4. Mechanical saw-01 nos
		block			5. Crane – nil
					6. Boat-01 nos

#### However the earth removing and road clearing equipment available in MCL

Basundahara is given below

Name of the equipments	Nos.	Available with
	available	
Bulldozers wheeled/chain	4	MCL, Basundhara Area, Tikilipara
Dumper	13	MCL, Basundhara Area, Tikilipara
Earth movers	13	MCL, Basundhara Area, Tikilipara
Cranes-Heavy Duty, Fork Type	3	MCL, Basundhara Area, Tikilipara
Tipper-Heavy Duty	3	MCL, Basundhara Area, Tikilipara

## 3.1(3) Alternative Energy Sources & Specialised Equipments

Item	Nos. available	Available with
Gas Cutters	2	MCL, Basundhara Area, Tikilipara
Jack with 5 ton lift	2	Civil Defence, Rourkela
	1	Sundargarh Fire Station
Iron shod levers, 10 ft. long	16	Civil Defence, Rourkela
Sledge hammer	9	Civil Defence, Rourkela
Heavy Axe	6	Civil Defence, Rourkela
Single sheave snatch block	5	Civil Defence, Rourkela
Set of rope tackle (3 sheave – 2 sheave)	2	Civil Defence, Rourkela
Gloves-Rubber, Tested upto 25,000 volt	4	MCL, Basundhara Area, Tikilipara
Blankets	107	Civil Defence, Rourkela
Electric Generator	5	MCL, Basundhara Area, Tikilipara
	1	DDA, Sundargarh
Bulldozers wheeled/chain	4	MCL, Basundhara Area, Tikilipara
Dumper	13	MCL, Basundhara Area, Tikilipara
Earth movers	13	MCL, Basundhara Area, Tikilipara
Cranes-Heavy Duty, Fork Type	3	MCL, Basundhara Area, Tikilipara
Tipper-Heavy Duty	3	MCL, Basundhara Area, Tikilipara
Pump High pressure protable	4	Irrigation, Sundargarh
Extension Ladder	2	Civil Defence, Rourkela
Fire extinguishers ABC Type	16	Civil Defence, Rourkela
	80	MCL, Basundhara Area, Tikilipara
Fire extinguishers CO2 Type	4	Civil Defence, Rourkela
	7	MCL, Basundhara Area, Tikilipara
	1	DDA, Sundargarh
Fire extinguishers Foam Type	16	Civil Defence, Rourkela
Fire extinguishers DCP Type	1	Civil Defence, Rourkela
	1	MCL, Basundhara Area, Tikilipara
Stretcher normal	8	Civil Defence, Rourkela
	2	MCL, Basundhara Area, Tikilipara
Stretcher medical evacuation	1	MCL, Basundhara Area, Tikilipara
First Aid Kits	40	Civil Defence, Rourkela
	3	MCL, Basundhara Area, Tikilipara
Portable oxygen cylinders	2	MCL, Basundhara Area, Tikilipara
Portable ECG	1	MCL, Basundhara Area, Tikilipara
	2	RGH, DHH
Portable suction unit	2	MCL, Basundhara Area, Tikilipara
	4	DHH
Hygiene-Water Filter	2	Irrigation, Sundargarh
	1	Dist. Fishery, Sundargarh
	2	DDA, Sundargarh

Water Tank	2	MCL, Basundhara Area, Tikilipara
	1	DDA, Sundargarh
Tent Arctic	1	DIC, Sundargarh
Tarpaulin	11	Civil Defence, Rourkela
	1	Dist. Fishery, Sundargarh
	1	DDA, Sundargarh
Polythene Sheets	300	Collector, Sundargarh./all tahasil level
4 whell drive vehicle	1	Dist. Fishery, Sundargarh
	7	MCL, Basundhara Area, Tikilipara
	1	DIC, Sundargarh
	2	DDA, Sundargarh
	13	DHH/PHC/CHC
Truch (Medium Veh)	2	MCL, Basundhara Area, Tikilipara
Mini Bus	2	DHH/PHC/CHC
Bus (Heavy Veh)	1	MCL, Basundhara Area, Tikilipara
Light Ambulance Van	18	DHH/PHC/CHC/SDH
VHF Sets Static	2	MCL, Basundhara Area, Tikilipara
VHF Sets Mobile	2	MCL, Basundhara Area, Tikilipara
Walkie Talkie Sets	16	MCL, Basundhara Area, Tikilipara
	2	Collector, Sundargarh
HF Sets Static	1	Civil Defence, Rourkela
PH meter	1	Dist. Fishery, Sundargarh
Plastic Drums	5	Civil Defence, Rourkela

### 3.1(4) First aid and health services

The Chief District Medical Officer, Sundargarh is the head of district for health services. The district head quarter hospital is at Sundargarh. There are 19 Community Health Center (CHC) and 56 Primary Health centers (PHC) are functioning in this Sundargarh district. The list of the CHCs & PHCs are given below.

Name of the sub-division	Name of the CHC	Name of the PHC
Sadar	9	31
Panposh	6	13
Bonai	4	12

Contact Phone Number of the Medical Staffs:-

Name of the medical officer	Name of the	Contact no.
	hospital/CHC/PHC	
Dr. Sashi Bhusan naik	ADMO(Medical)	9937360862
Dr. Umesh ch. guru	ADMO(FW)	9437243966
Dr. Shakti Prakash Padhee	ADMO(PH),Sundargarh	9439993013
Dr. Dibakar Choudhry	DMO, Sundargarh	9437249286
Dr. Prahalad ku. Pandab	DLO, Sundargarh	9439999152
Dr. Bira Kishore Patel	DTO, Sundargarh	9437055664
Dr. Urmila Mishra	SDMO, Bonai	9439993426
Dr. Puspa Mitra Mishra	SDMO, Panposh	9439993423
Dr. Rita Maxima Barla	Subdega CHC	9439996828
Dr. Manoranjan Patra	Koira CHC	9437837259
Dr. Ghanashyam Soreng	Laing CHC	9437723229
Dr. Debraj Hansda	Bisra CHC	9437758058

Dr. Sushil ku. Parida	Kutra CHC	9439993432
Dr. Nutan Kujur	Mangaspur CHC	9437757962
Dr. Rajesh Hemrum	Majhapada CHC	9439204360
Dr. Lalu ch.Tanty	Bargaon CHC	9539993587
Dr. Patitapabana Barik	Gurundia CHC	9439996796
Dr. Sanjib ku. Naik	Birkera CHC	9437379885
Dr. Sidheswar Majhi	Hatibari CHC	9437277405
Dr. Rabindra nath Majhi	Kuarmunda CHC	9437140090
Dr. Gopal ch. Ray	Kinjirkela CHC	9437116491
Dr. Khetra mohan Chhatria	S.bolang CHC	8658954320
Dr. Jagdish Dehury	Sargipali CHC	9437250170
Dr. Arabinda Mishra	Lahunipara CHC	9437740882
Dr. Sradhakara Gartia	Hemgir CHC	9439996908

#### List of Ambulance service of the district:-

Place of Ambulance	Number of Ambulance
Sundargarh Head Quater	02
Bargaon CHC	01
Mangaspur CHC	01
Kuarmunda CHC	01
Hatibari CHC	01
Lahunipara CHC	01

Beside this 21 nos of 108 & 102 Ambulances are running around the clock.

#### List of Blood Bank.

- 1. Sundargarh Head Quarter
- 2. RGH, Rourkella
- 3. Bonai CHC

#### **Blood Bank storage center:-**

1. Rajgangpur CHC

#### FOR HEAT STRESS DISORDER

Sundargarh district experiences severe heat wave during March to June which cause loss of life. The CDMO Sundargarh has made an action plan for control of heat stroke in Sundargarh district.

At DHH one separate room to be created for receiving heat wave affected patients. The room will be provided with two no. of cooler, fans and generator. The service of the medical and paramedical staff will be provided round the clock for proper treatment of affected patients. Sufficient ice pack will be provided to the patient and adequate IV fluids, ORS, oxygen cylinder and necessary medicines should be kept ready to treat heat stroke patient.

The ADMO (PH), Sundargarh will remain over all charges of District Heat Stroke Management. At sub-division level the CDMO will supervise and monitor in their respective area.

At block level the PHC/CHC/UPHC Medical officer will be over all charge of the area.

#### 3.1(4) Availability of V.H.F. Sets:

There are One VHF set at district office, each police station, out-post and each fire station available.

## 3.1(5) Availability of country boat

SI.N	Name of the	Name & Address of the	Type of Boat	Name of	Location of
0	Tahasil/	Boat owner	(Country/Power)	the river	the Boat
	Block			system	
1	Lahunipara	Shri Pramod Rana	country	Brahmani	Tumkel
2		Shri Biranchi Singh	do	Koel	Pasara
3		Shri Anil Toppo	do	koel	Rilen
4	Kuarmunda	Shri Krishna Khadia	do	koel	Rilen
5		Shri Pradeep kumar Majhi	do	Koel	Pasara
6		Shri Dambaru Barik	do	Koel	Bijubandh
7	Sundargarh	Shri Mandhar Naik	do	lb	kundukela
8	Lathikata	Shri Rabindra Jhara	do	Brahmani	Garjan
9		Shri Dinesh Pandey	do	Brahmani	Tainsar

#### 3.1(6) FAIR PRICE SHOPS as per new system (NFSA) :-

SL. NO	BLOCK NAME	Total No. of fair price shops
1	Balisankara	16
2	Bargain	13
3	Biramitrapur (M)	06
4	Bisra	14
5	Bonai	13
6	Gurundia	13
7	Hemgir	19
8	Koira	12
9	Kuarmunda	20
10	Kutra	16
11	Lahunupara	17
12	Lathikata	15
13	Lephripara	17
14	Nuagaon	20
15	Rajgangpur	12
16	Rajgangpur (M)	08
17	Rourkela (M)	121
18	Subdega	14
19	Sundargaarh	16
20	Sundargarh (M)	01
21	Tangarpali	13
TOTAL	21	396

#### 3.1 (7) Mills name, miller code and place of business

SI. no	Name of the custom miller	Mille code	Place of business	Name of the block
1	Agrasen rice mill	M301402	Badgudhiali	Kutra
2	Jagannath agro ind.	M300401	Urumkela	Bisra
3	Jai jagannath rice mill	M300803	Bijabahal	Kuarmunda
4	Jai gisai agro food	M300802	Bijabahal	Kuarmunda
5	Maa bhawani rice mill	M300201	Latagaon	Kutra
6	Maa santoshi rice mill	M301601	Kandabahal	Sadar
7	Radha gopi rice mill	M30001	Bisra	Bisra
8	Shiva parbati rice mill	M301401	Mandiakudar	Rajgangpur
9	Shree radhey Krishna food processing Ind, (P) Itd	M301603	Mahuljore	Lathikata
10	S.R.Agro	M300402	Tikayatpali	Lathikata
11	Utkal rice mill	M301602	Jamtalia	Sadar
12	Vidya minerals (P) Itd	M301001	Arkeikela	Nuagaon
13	Maa basanti rice mil	M300202	Jharmunda	Bargaon
14	Jbs re-rollers (P) Ltd	M300203	Govindpur Tileimal	Bargaon

#### 3.1(7) Animal Husbandary resources

- 1. No. of sub-divisions: 03
- 2. No. of block head quarter Vety. Dispensaries: 17
- 3. No. of Vety. Hospitals functioning independently outside blocks: 01 (Rourkela)
- 4. No. of Live stoke Aid Center (LAC) in the district: 112

Name of the sub-division	Vety. Institution	No. of LACs
Sundargarh	VH ,Sundargarh	02
	VD, Kundukela	03
	VD, Majhapara	04
	VD, Tangarpali	05
	VD, Lephtipara	04
	VD, Darlipali	03
	VD, Hemgir	03
	VD, Gopalpur	03
	VD, Balisankara	05
	VD, Kinjirkela	04
	VD, Subdega	09
	VD, Bargaon	07
	VD, Kutra	04
	VD, Rajgangpur	03
	VD, Kansbahal	01
Total	15	60
Panposh	VH, Rourkela	04
	VD, Kuarmunda	03
	VD, Biramitrapur	02
	VD, Hatibari	04

	VD, Lathikata	02
	VD, Kalunga	05
	VD, Bisra	06
Total	7	26
Bonai	VD, Bonai	03
	VD, S. Bolang	02
	VD, Lahunipara	02
	VD, Khuntagaon	03
	VD, Satkuta	01
	VD, Gurundia	05
	VD, Jarda	03
	VD, Koira	06
Total	8	26

## Monitoring unit to check in the time of natural disaster:-

Monitoring unit	Headed by	Team members
District level monitoring unit	CDVO Sundargarh	ADVO (LP),ADVO
	_	(DC),AFDO,SNG one clerk
		,one data entry operator, one
		peon
Sub-Divisional level	Concerned CDVO	DD/HQ/VAS, one clerk, one
monitoring unit		peon
Block level monitoring unit	Concerned BVO	VAS/AVAS,VO, Livestock
-		Assistant, Attendant in MVU
		& LIs

## 3,1(7) List of NGOs:

SI	Name of NGOs	Name / contact no / e-mail	Area of	Sector
no.		ID	Operation	
1	Anchalik seva	Ram ch. Kumbhar	Hemgir	Child labour
	samiti	Mob. No. 9437757767		
2	PRAGRATI	Rajendra Behera	Sundargarh	Women Empowerment
		Mob.No.9437684503		and integrated tribal
		beherarajendrakumar@yahoo		development
3	SEWAK	Amiya kanta Naik	Tangarpali	Women & Child
		Mob. No9437083288		development
		sewaksundargarh@rediffmail		
4	AVA	Bulu	Sundargarh	Women and child
		Mob.No.9437836946		Devtt old age & HIV AIDS
12	ANGNA	Rimish Ekk.No.9937875466	Kutra	Agriculture/health
		ekkarimish@reiffmail.com		/socio-culture
14	LOVE SOCIETY	Manohar Dung Dung	Kutra	Education and orphanage
		Mob. No.9439949941		
		Love		
		org2002@rediffmail.com		
18	IOVA	Rasmi Tete	Sianbahal	Orphanage
19	SYS	Jagabandhu Pruseth	Bhikampur	NABARD'S project

		Mob.No.9556478465		Farmer's club
24	VOWEL	Balmukunda Sukla	Kuarmunda	Women empowerment
		Mob. No.9437212604		livelihood &
				sanitation
26	UGWT	Arun ku. Parida	Rourkela	
		Mob. No.9438515313		
		ugwt.odisha@gmail.com		
27	ANWESAN	Sachala Panda	Rourkela	Child development and
		Mob. No.9437408120		orphanage
		Anwesan.odisha@gmail.		
		com		
34	ENVY CARE	Srikant Satpathy	Rourkela	Health and sanitation
		Mob. No.9437152503		
36	VISTAR	Randhir	Rourkela	Night Shelter home co-
		Mob. No.9437212368		ordination with Rkl
				coorporation
40	Vikash Pratitsan	Ramakanta Bhanja	Bonai	Health related
		Mob. No.9437117226		
		vikashpratistan@gmail.c		
		om		
42	SGUP	Shyam Sundar Rout	Lahunipara	NABARD project
		Mob.No.9439905556		
		Bonaisgupsng@gmail.co		
		<u>m</u>		
43	YAVADR	Ajaya kumar	Lahunipara	Gaon and jungle yojana
		Mob.No.9438142338		
		Yavard01 02@yahoo.co.in		
44	JEEVAN VIKASH	Bhajamana Mahanta	Lahunipara	PAUDI BHUYAN tribal
		Mob. No.9437168823		development
		jeevanvikashodisha@gm		
		ail.com		
46	Chetna	Chandra Sekhar Mahanta	Lahunipara	RNTPC(health)
		Mob. No.9437952801		

## **RISK/HAZARD ANALYSIS**

#### 4.1 History of Disaster in the District.

Type of Hazard	Year of	No of	Population affected	Human	Animal
	Occurrence	villages/		causality	causality
		ULBs			
		affected			
Lightning		Nil	Nil	13	Nil
Sun-stroke	2010	Nil	Nil	Nil	Nil
Fall of wall		Nil	Nil	Nil	Nil
Lightening		Nil	Nil	Nil	Nil
sunstroke	2011	Nil	Nil	Nil	Nil
Fall of wall		Nil	Nil	2	Nil
Lightning	2012	Nil	Nil	18	Nil
Sunstroke		Nil	Nil	8	Nil
Fall of wall		Nil	Nil	Nil	Nil
Lightening	2013	Nil	Nil	23	Nil
Sun stroke		Nil	Nil	1	Nil
Fall of wall		Nil	Nil	Nil	Nil
Lightening	2014	Nil	Nil	12	Nil
Sunstroke		Nil	Nil	Nil	Nil
Fall of wall		Nil	Nil	Nil	Nil
Lightning	2015	Nil	Nil	17	Nil
Sunstroke		Nil	Nil	nil	Nil
Fall of wall		Nil	Nil	Nil	Nil

## 4.2 Seasonality of Hazards

Type of Hazards	Jai	n-M	ar		Ар	ril-J	une	;	Jul	y-S	ер		Oc	t-De	ес	
	Н	С	Α	I	Н	С	А	Ι	Н	С	Α	I	Н	С	А	Ι
Flood									•			•				
Cyclone					•			•					•			•
Earthquake																•
Heatstroke					-	•										
Drought								•								
Hailstorm				•												

H: Human, C: Crop, A: Animals, I: Infrastructure

# CHAPTER – V, Risk Assessment

## **Risk Assessment**

#### 5.1 Risk Assessment

Type of Hazards	Time of Occurrence	Vulnerable areas
Flood	August -September	Sundargarh, Tangarpalli,
		Lephripara,Subdega
		BalisankaraKutra,
		Kuanarmunda.Bisra,
		Lathikata,Nuagoan,
		Lahunipara, Bonai, Gurundia, Koira
Drought	Sept-December	All block and ULB
Sunstroke	April - June	All Block and ULB
Fire	Throught the year	All Block and ULB
Lightening	April-August	All block and ULB

## **Mitigation Plan**

## 6.1 Sector wise Vulnerability Reduction Measures:

Type of Sector	Sub-Sector	Mitigation Measures	Responsible Department/	Time Frame
			Personnel	
	IEC Activities	• Distribution of leaflets ,	DIPRO &	Through out the
Infrastructure		posters & wall painting	NGO	year
Developoment			Co-ordination	(With regular
		Awareness generation	Cell.	intervals)
		programme in schools		
		and colleges,		
		conducting padayatra		
		other and relies.		
		Organizing staff		
		development and		
		refresher training to		
		concerned dept., task		
		force team NGO and		
		CBOs .		
		Conduct regular Mock		
		Drill .		
		Plantation Programme.		

	Road	Identification / repair of	PWD , RD	During normal
		main and alternative	and Block	Time &
		routs		Immediately
		Repair of identified		after
		vulnerable points.		disaster
		Conversion to pucca		
		roads of all		
		• village roads .		
		Encourage water ways		
		ferry's		
		Strengthening and	Irrigation	
		raising the height of	Dept	
		weak embankments,		
		points		During pre-flood
	Embankment	Storage of flood fighting		season
		materials like		
		sandbags , bamboo's		
		mats etc.		
		Regular maintenance of	R&B&RD	<b></b>
	Bridges	Bridges.	dept	During normal period
				penou
		Identification of places		During normal
		for preparation of	Sub-Collectors,	period
		mounds and cattle	BDOs &	
	Safe Shelters	shelters .	NGOs	
		Ensure multipurpose		
		use of shelters by		
		community, schools,		
		NGOs, CBOs .		

Infrastructure	Communication	<ul> <li>Ensure proper maintenance of Telephone, FAX, WLL Phones ,Wireless &amp; VHF sets .</li> <li>Ensure timely setting of Wireless Stations in District / Block Office.</li> <li>Installation of VHF / HAM Radio in all the Block Headquarters</li> </ul>	BSNL, OSDMA, SP signal	April-May
Developoment	Drinking Water & Sanitation	<ul> <li>Block Headquarters</li> <li>Assessment of running /defunct Tube wells &amp; make necessary arrangements</li> <li>Identification of scarce water pockets installation of water supply system.</li> <li>Identification of TWs which are likely to sub- merge and raising of its platform height.</li> <li>Arrangement of Tankers / fibre Tank.</li> <li>Assessment of requirement of disinfectants and ensure its regular use.</li> </ul>	PHD & RWSS	During normal time & immediately after disaster

IEC Activities Distribution leaflets	<ul> <li>Distribution of leaflets , posters &amp; wall painting ,</li> <li>Conducting meeting / workshops, staff development training , orientation to village level volunteers , taskforce members</li> <li>Awareness generation programme such as conducting rallies/ street plays etc.</li> </ul>	CDMO, CDVO & NGO	Pre, during & post disaster period.
---	--	---------------------	--

Health & Animal Husbandry	Vaccination / Disinfections	<ul> <li>Procurement &amp; stocking of vaccines.</li> <li>Regular vaccination of domestic animals</li> <li>Regular dis-infection of TWs , Wells &amp; Ponds .</li> <li>Regular cleanliness of Medical / Hospital</li> <li>Campus</li> <li>Procurement of Refrigerator for Veterinary Hospital.</li> </ul>	CDMO & CDVO	Pre, during & post disaster period.
	Training	<ul> <li>Impart trainings on Health care, Sanitation, Insurance First Aids to Medical staff as well as volunteers</li> </ul>	CDMO	During normal period.

Type of Sector	Sub-Sector	Mitigation Measures	Responsible Department	Time Frame
IEC Activities		<ul> <li>Distribution of leaflets , posters &amp; wall painting</li> <li>Conducting meeting workshops staff development training , orientation to village level volunteers &amp; to beneficiaries on EDP (Entrepreneurship Development Programme).</li> <li>Awareness generation programme such as conducting rallies &amp; street plays etc.</li> </ul>	BDOs,DIC, Banks	During Normal period.
Livelihood Sector	Agriculture	<ul> <li>Alternative cropping , Installation of L .I. Points</li> <li>Crop Insurance, Provision of Credit Facilities &amp; Cold Storage</li> </ul>	Dy. Director Agriculture & DAOs ,	During Normal period.
	Horticulture	<ul> <li>Raising, Seedling training &amp; Insurance facilities .</li> </ul>	Dy. Director Horticulture Department.	During Normal period.
	Fishery	<ul> <li>Providing fishery technology &amp; training</li> </ul>	District Fishery Officer	During Normal period.

## Sectors Wise Vulnerability Reduction Measures

		Distribution of leaflets ,     posters wall painting	Block ,	
Insurance	IEC Activities	<ul> <li>posters , wall painting</li> <li>Conducting meeting workshops staff development training , orientation to line department , Block functionaries, NGOs , village level volunteers &amp; to beneficiaries on Insurance Schemes.</li> <li>Awareness generation programmes such as conducting rallies street</li> </ul>	Insurance Companies , Agriculture Department , Bank , NGOs.	During normal period.
	Infrastructure	<ul> <li>plays etc.</li> <li>Maintenance of Roads / Building</li> <li>Maintenance of Block Level / GP Level Storage go down</li> </ul>	R & B,	During normal period.
	Life & Livelihood	<ul> <li>Insurance of life, livestock ,Crop &amp; small business units etc.</li> </ul>	Block Insurance Companies ,Agriculture Department , Bank , NGOs.	During Normal period.

information .	Planning & Response IEC, Relief & Rehabilit ation Activities.	<ul> <li>Renewal of Block Contingency Plan at regular intervals .</li> <li>Aware Community through distribution of leaflets, posters &amp; wall painting .</li> <li>Awareness generation programme such as</li> <li>conducting rallies ,street plays etc.</li> <li>Conducting meeting workshops staff development training , orientation to line department , GP functionaries, NGOs , village level volunteers &amp; to beneficiaries on Contingency Plans.</li> <li>Regular mock drill at various level .</li> <li>Timely preparedness &amp; dissemination of warnings,</li> <li>carrying out search &amp; rescue , evacuation operations .</li> <li>Shelters to victims .</li> <li>Protection to livestock.</li> <li>Carry out emergency relief operation .</li> <li>Clearance of debris &amp; disposal of dead bodies &amp; maintenance of sanitation.</li> <li>Damage assessment .</li> <li>Taking care of StarvationCases.</li> <li>Maintenance of law and order.</li> <li>Co-ordinance &amp; Sharing of information .</li> </ul>	Block and all Line Departments, NGOs & CBOs.	
---------------	--	---	--	--

# CHAPTER – VII, Crisis Response Structure

## Crisis Response Structure of the District

## A. Early Warning Dissemination and Response Plan:

Department	Response System			
	Preparedness	Pre (after Warning)	During Disaster	Post Disaster
District Control Room	<ul> <li>Setting up Control Room and ensuring round the clock functioning</li> <li>Assignment of duties to the District Level officials and Sub collectors/ Tahasildars/BDOs</li> </ul>	-	-	Providing     information     about the     precedence of     disaster and     information     about the     relief and     rehabilitation     programme
	<ul> <li>Tahasildars/BDOs</li> <li>Arrangement of vehicles and public announcement system with RTO &amp; DIPRO for warning dissemination</li> <li>NGO coordination and assignment of duty</li> <li>Proper record keeping and transmission of</li> </ul>	-	rumours	programme undertaken by the district administration
	information to all the levels • Early warning to fishermen			

	<ul> <li>Holding of Natural Calamity meeting</li> <li>Ensure proper maintenance and functioning of warning s &amp; communication systems</li> <li>Awareness generation among public on natural hazards</li> <li>Ensure Mock drill</li> </ul>			
Police	<ul> <li>Ensure functioning of the warning system.</li> <li>Formation of team</li> <li>Delegation of areas</li> <li>Formation of zones/Sub -Zones</li> </ul>	<ul> <li>Keeping close contact with DEO</li> <li>Deploy personnel to guard vulnerable embankment points</li> <li>Alert Police officials to remain at the Head Quarter</li> </ul>	<ul> <li>Collection of vital information</li> <li>Inform DEO after getting authentic message</li> </ul>	<ul> <li>Support         <ul> <li>District               officials and               volunteers               during               search and               rescue               operation</li> <li>Assist fire               brigade               personnel in               their efforts               Maintain               law and               order               situation</li> </ul> </li> </ul>
Revenue	<ul> <li>Holding of natural calamity meeting in the month of May and October.</li> <li>Joint</li> </ul>	<ul> <li>Close contact with EO</li> <li>Informing all concerned /public through revenue field</li> <li>Functionaries</li> <li>Alert revenue officials to</li> </ul>	<ul> <li>Collection of on the spot report from field functionarie</li> <li>Disseminati on of day to day position</li> </ul>	Collection of     on the spot     report     from field     functionaries     Dissemination     of day to day

	inspection	remain at the Head	about the	position about
	Formation of	Quarter	disaster at	
	Zones/Sub-	Quarter	all levels	the disaster at all
	Zones		<ul> <li>Liaison with</li> </ul>	levels
			block	Liaison
	Review		DIOCK	with
	progress			district,
	Arrangement			sub-
	of boats and			division
	transport,			and down
	based on the			
	risk			the line
	assessment,			
	for			
	evacuation			
	Provision/arr			
	angement of			
	rescue kit at			
	risk prone			
	area.			
	Equipments			
	to be ready			
	Formation of			
	team			
	Delegation of			
	areas			
Health	List out the	Medical and	Arrangemen	• IEC
	staff with	Paramedical staffs will	t of medical	activities
	contact	be directed to join	help for the	regarding
	address	Head Quarter	rescued.	health and
	Stock	immediately	<ul> <li>Inform to</li> </ul>	sanitation
	position of	<ul> <li>Settings of a Control</li> </ul>	respective	
	the sub-	Room and will be kept	Para	
	center and	operational for 24	medical	
	PHC/AWCs	hours	staff	
	Prepare the	<ul> <li>Delegation of duties</li> </ul>	regarding	
	plan and	/Area distribution	evacuated	
	indent for	<ul> <li>Request CDMO and</li> </ul>	people.	
	stock	requisition of vehicle		
	• Train	Meeting of Sector		
	Paramedical	MO/Supervisors		
L		<u> </u>	1	

	staff/ ANMs	<ul> <li>Record keeping</li> </ul>	
	/ male		
	health		
	workers /		
	volunteers/t		
	ask forces/		
	Anganwadi		
	workers for		
	use and		
	providing		
	minimum		
	health		
	services to		
	the		
	community.		
•	Arrange for		
	mobile health		
	unit for		
	inaccessible		
	areas		
•	DDC at		
	village level		
•	Health		
	awareness		
	campaign		
•	Re install		
	telephone		
	connection		
•	Arrangement		
	of vehicle for		
	uninterrupted		
	mobility		
•	Repair of		
	Sub Centers		
	buildings		
•	Registration		
	of Birth		
	/Death and		
	other vital		
	events		

	• Di	is-						
	int	fections of						
	Di	rinking						
	Wa	ater						
	So	ources						
	th	rice before						
	flo	ood season						
	at	least, one						
	m	onth before						
Irrigation	• Ho	olding of	•	Suspension or	٠	Coordination of	٠	Damage
	na	atural		cancellation of all		the information		assessment
	са	alamity		leaves of instruction		and keeping a	٠	Identification of
	m	eeting in		to the concerned		strict vigil over		areas for
	th	e month of		person to join head		the situation		clearance
	M	ay and		quarter immediately.		and act	٠	Delegation of
	0	ctober	•	Arrangement of all-		accordingly.		team
	• Av	wareness		important telephone	• Mai	ntenance of	٠	Monitoring of
	ge	eneration		line and number in	reco	ord for		work
	• Fo	ormation of		order	info	rmation	٠	Proposal to the
	Zo	ones/Sub-	•	Arrangement or	gen	eration and		government for
	zo	ones		requisition of Jeeps/	diss	semination.		repair and
	• Re	eview		Trekkers/ Auto	• C	co-ordinate with		restoration
	pr	ogress		Rickshaw to	D	District		
	● Pr	rovision/		disseminate received	A	dministration		
	ar	rangement		warning information				
	of	sand bags		to the population of				
	in	risk prone		vulnerable/ weak				
	ar	ea		places.				
	• Ec	quipments	•	Maintenance of				
	to	be ready		record for information				
	• Fo	ormation of		generation and				
	te	am		dissemination.				
	● Ar	rrangement	•	Co-ordinate with				
	of	vehicle		District Administration				
	• De	elegation of	•	Deployment of				
	ar	eas		concerned staff to				
				update information				
	i			20	<u> </u>		l	

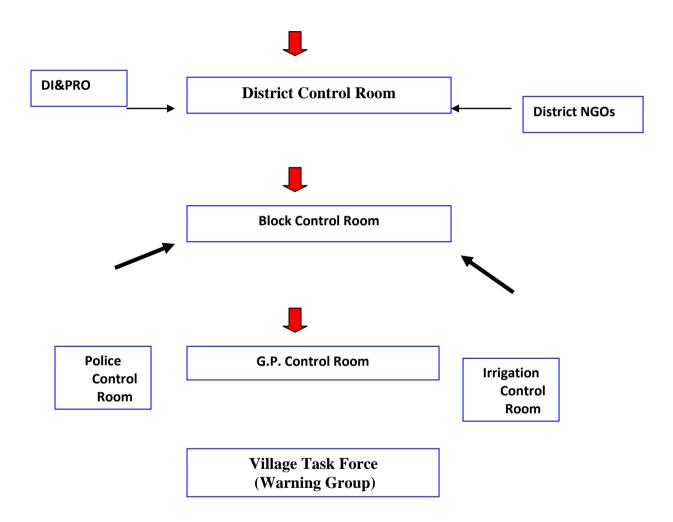
			regarding water level			
			and velocity of			
			flowing water in the			
			rivers as well as			
			about possible			
			breaches, scorings,			
			piping, seepages etc.			
		•	Ensure deployment of			
			country boats at			
			vulnerable points.			
		•	Rain recording and			
			submission of report			
			to District Control			
			Room.			
		•	Arrangement of sand			
			bags			
RD & R&B		•	Suspension or	•	Coordination of	Damage
	Identification of weak-		cancellation of all		the information	
	points		leaves of instruction		and keeping a	assessment
	Repair of weak		to the concerned		strict vigil over	<ul> <li>Identification of</li> </ul>
	roads/structures		persons to join head		the situation	
	∕canals before		quarter immediately.		and act	areas for
	hazard season	•	Arrangement of all-		accordingly.	clearance
	Stockpiling of building		important telephone	• Ma	intenance of	
	material		line and number in	rec	ord for	<ul> <li>Delegation of</li> </ul>
	Arrangement of		order.	info	ormation	team
	equipments for	•	Maintenance of	ger	neration and	
	road clearance		record for information	dis	semination.	<ul> <li>Monitoring of</li> </ul>
			generation and	• (	Co-ordinate with	work
			dissemination	[	District	
		•	Co-ordinate with		Administration	Proposal to the
			DistrictAdministration			government for
		•	Clearance of roadside			repair and
			dead trees posing			restoration
			threat to			
			communication, life			
			and electricity.			
L		I				

	a linetallation ().	a Ta informa all is a ff	A Originality of the	- Demosit
RWS&S	Installation of tube-	• To inform all its staff	Coordination of	• Damage
	wells	members to report their	the information	assessment
	<ul> <li>Site visit and</li> </ul>	respective headquarters	and keeping a	<ul> <li>Identification of</li> </ul>
	report preparation	Close contact with DEO	strict vigil over	areas for
	Awareness	<ul> <li>Arrangement of water</li> </ul>	the situation	clearance
	generation for	tankers	and act	<ul> <li>Delegation of</li> </ul>
	using bleaching	Procurement collection	accordingly.	team
	Helping BDO	of water purifiers	<ul> <li>Maintenance of</li> </ul>	<ul> <li>Monitoring of</li> </ul>
	during emergency	<ul> <li>Stockpiling of</li> </ul>	record for	work
	Supply of drinking	accessories	information	<ul> <li>Proposal to the</li> </ul>
	water during	<ul> <li>Repairing the defunct</li> </ul>	generation and	government for
	emergency	tube-wells	dissemination.	repair and
	Site selection and	Raising	Co-ordinate with	restoration
	water test in	platforms/height of the	District	
	Pallasuni (BBSR)	tube wells in low lying	Administration	
	Collection and	areas.		
	storing of K-			
	018H2s test			
	stripe, bottle,			
	bleaching,			
	halogen tablets,			
	tube well			
	accessories			
	Area wise			
	deployment of			
	staff, fitter,			
	Mason, APD			
Animal	<ul> <li>List out staff</li> </ul>	<ul> <li>On receipt of warning</li> </ul>	<ul> <li>Record keeping</li> </ul>	Damage
	members with	ask all the staff to join	Information	Sanago
Husbandry	contact address	duty immediately	dissemination to	assessment
Dep.	Vaccination of cattle	<ul> <li>Deployment of staff to</li> </ul>	concerned quarters	<ul> <li>Identification of</li> </ul>
	population	the inaccessible areas	(Sub-Divisional	
	<ul> <li>Provision of supply</li> </ul>	Regular maintenance of	Vet. Officer)	areas for
		<ul> <li>Regular maintenance of records</li> </ul>	Maintenance of	clearance
	of yearly medicines	Co ordination with		
	Arrangement of     mobile booth units in		regular flow of	<ul> <li>Delegation of</li> </ul>
	mobile health units in	higher authorities	information	teem
	inaccessible areas			team
	<ul> <li>Health awareness</li> </ul>			

	campaign			<ul> <li>Monitoring of</li> </ul>
	campaign			<ul> <li>Monitoring of</li> </ul>
	Arrangement of			work
	vehicle for			
	uninterrupted			Proposal to the
	mobility			government for
	Repair of LI Centers			repair and
	and other necessary			restoration
	equipments			
Electric	Regular	Alert all staff to get	<ul> <li>Disconnecti</li> </ul>	Restoration
	identification	back to their	on of	of electricity
	of faults	respective head	electricity to	
	Regular	quarters	the affected	
	checking and	Retrofitting of weak	areas	
	repair of	points if found		
	weak	Disconnection of		
	points/Trans	electricity in the		
	formers	event of an		
	<ul> <li>Stockpiling of</li> </ul>	emergency		
	equipments/	Arrangement of		
	accessories	alternative energy		
	Skill	sources such as		
	development	generators and fuel		
	training/orie	for generators		
	ntation			
	Precautions/			
	protections			
	near high			
	voltage electric			
	equipments			
	installed			
	Stopping			
	illegal			
	consumption			
	of electricity			
NGOs	<ul> <li>IEC activities on</li> </ul>		<ul> <li>Collect and</li> </ul>	Coordinate with
	disaster	volunteers to close	disseminate	District
	management	contact with NGO/GP/BDO	authentic	administration
	<ul> <li>Community</li> </ul>	immediately	information	to help in
	mobilization	<ul> <li>Arrangement of all –</li> </ul>	regarding weather	disseminating
	<ul> <li>Ensure regular</li> </ul>	important telephone line	forecast, movement	information
				iniornation

meeting of NGO co-	and number in order.	and velocity of the	regarding the
ordination cell	Engage Volunteers to	cyclone, possible	disaster and
<ul> <li>Disseminate all</li> </ul>	disseminate received	rain, amount	
government aided	warning/ information to	floodwater released	help in
programme to the	the population of	from Hirakud Dam,	coordinating
community	vulnerable / weak places	river Mahanadi and	relief & rehab
<ul> <li>Ensure regular mock</li> </ul>	Attend emergency	Kathojodi to the	measures.
drill	meeting of BDMC, NGO	communities.	
<ul> <li>Ensure regular</li> </ul>	Co-ordination Cell, GPDMC and organize	<ul> <li>Try to check</li> </ul>	
bleaching / use of	village Disaster	rumours.	
disinfectants in the	Management Committee	Collection of local	
	meetings.		
drinking water	Maintenance of record for	flood condition	
sources	information generation	reports and pass on	
<ul> <li>Organize workshops         <ul> <li>.</li> </ul> </li> </ul>	and dissemination	to Block	
seminar	Co-ordinate with Block	Administration,	
meeting/training on	Administration, GPDMC	INGOs and Media	
community based	and PDC	for possible	
disaster	Incase of flood provide	support.	
management	information to the Block	<ul> <li>Make spot visit to</li> </ul>	
<ul> <li>Long term mitigation</li> </ul>	Control Room regarding	see embankments,	
strategies	water level and velocity of flowing water in the rivers	constant hourly	
	as well as about possible	contact with	
	breaches, scouring,	irrigation	
	piping, seepages etc	department to	
	Support Block	ensure the dispatch	
	Administration regarding	of sand bags to	
	deployment of country	weak points, etc.	
	boats at vulnerable points	Collection of	
		information on	
		places where	
		breaches occurred	
		/ likely to occur	
		due to seepage /	
		over topping /	
		damage to	
		embankments	





## STANDARD OPERATIONS PROCEDURE (SOP)

#### FOR DISTRICT EMERGENCY CONTROL ROOM, SUNDARGARH

### TELEFAX: 06622- 220362 & 1077 (Toll free) LOCATION: COLLECTORATE. SUNDARGARH

# START IMMEDIATELY ON RECEIVING WARNING OR INFORMATION ABOUT ANY

#### EMERGENCY FROM ANY SOURCE

- 1. Officer in charge of Control Room: The control room shall be in overall charge of the Collector. In the absence of Collector, ADM, PD DRDA, Emergency Officer or any other officer or staff on duty at that point of time shall remain in charge of Control Room. The person in charge of control room shall be personally responsible for implementing the SOP. She/he shall take all decisions as outlined below and sign for the Collector on all reports mentioned below. She/he shall not wait for orders from anybody.
- Assembly in Control Room: Following staff and officers shall assemble in the Control Room on getting any information from any source about any emergency. Apart from these, any other officer or staff who gets the information from any source will reach the Control room.
  - Collector, ADM, PD DRDA, Emergency Officer, Sub-Collectors, Excise Superintendent, GM DIC, Tahasildars, , CSO, DIPRO and RTO.
  - 2.2. All staff of emergency section, Stenos to Collector & ADM.
- 3. Getting the Control Room ready: Following preparatory steps will be taken up for keeping the control room functional during emergency.
  - 3.1. Shift two more phone lines to control room.
  - 3.2. Stocking of Diesel for running the generator sets.
  - 3.3. Charge the battery of VHF set of control room and staff car.
  - 3.4. Charge the battery of inverter.
  - 3.5. In case of cyclone warning, arrange four extra batteries.
  - 3.6. Charge the satellite phone and test it.
- 4. Alert all field officers: BDOs, Tahasildars, MOs, VAS, Police, Industries, Telephone, Agriculture, RWSS, RD, R&B, ICDS, Irrigation, WESCO, NH, PHD, Municipality, MLAs, MPs, MIs, CI/DI/SIs, Station Director, All India Radio. DIPRO shall inform the media. Warning shall be issued in the following format:

Emergency Warning Message No.	Dt.
Info.	
To: SP/ All OsIC/ IsIC/ BDOs/ Tehsildars/ Sub Collectors/ Me	dical Officers/ EE R&B/
EE RD/ GM DIC/ DIPRO/ EE Irrg. Divn. / EE WESCO / DD	A, / EOs of ULB./ CI of
Schools/ DIs of Schools/ DSWO/ EE RWSS / EE NH/ EE PH	ID
(Space for message)	
(Opace for message)	
(Priority)	
CRASH	
	Collector,Sundargarh

- 5.Call up the officers and ensure that they remain in headquarters.
- 5. Prepare a logbook for recording chronological sequence of events.
- 6. Food and Kerosene:
  - 6.1. Check up availability of food (rice, chuda and *Gur*) and kerosene at block headquarters, with storage agents and other inaccessible pockets. BDOs shall contact all Storage Agents. They shall personally visit the Godowns and verify the stocks. The Agents shall remain present at the store round the clock. BDOs shall immediately depute one officer to the place where the storage Godown are located.
  - 6.2. Seize the Godown. ACSO, MI and CSO shall remain in charge of Store Godown and Haller Mills.
  - 6.3. Direct the Godown and FCI to remain open on all days, including Sundays and holidays, till situation gets back to normal.

- 6.4. Start movement of food stock and Kerosene Oil from block headquarters to areas that are likely to be cut-off.
- 6.5. Start movement of food stock and K. Oil from district headquarters to block headquarters.
- 7. Check availability of sand bags

Get sandbags from the line deptts like R & B, RW, MI, Irrigation, BDOs.

- 8. Health sector: Make a rapid assessment of the following.
  - 8.1. Check up the stock of medicines, bleaching powder, halogen tablets. If necessary, send immediate requisition.
  - 8.2. Start movement of medicines, bleaching powder, etc. to PHCs/CHCs.
  - 8.3. Ensure that medical officers are in place at the PHCs and CHCs through police stations, blocks and Tahasildars.
  - 8.4. CDMO shall decide the locations of camps.
  - 8.5. All CDPOs shall be teamed up with the MO of PHC/ CHC with their vehicles and supervisors.
- Vehicles: Requisition 10 small and 8 big vehicles immediately. Further requisition will be made as per need.
- Empower field officials to requisition vehicles. Send 10 requisition forms to each Tehsildar,
   BDO and Police station.
- 11. Boats: Requisition boats within district. Requisition boats from ODRAF
- 12. Ask CSO to remain in readiness for supply of stocks of rice and chuda.
- 13. Close educational institutions after making an assessment of the seriousness of the emergency.
- Veterinary measures: Immediately contact MD, OMFED and tie up the supply of cattle feed.
   CDVO shall make assessment of vaccines and fodder availability.

- 15. Air dropping zones: Use the lat-long book for identifying the air dropping zones. Make an advance list of villages where air dropping may be needed.
- 16. Each JE of RD, R&B, and NH & IRRIGATION shall keep ready a gang of 20 persons (severe cyclone- 40-person gang) with axes and saws. They will also have one chain-pulley system ready. Requisition the services of officers who have been effective in the past. Allot areas to them with full powers of decision making on the spot.
- 17. Make a thorough assessment of relief items available in stock at different places.
- 18. Functional distribution of work: Following functional distribution of works shall be done. Each team will have staff and resources. The team leader will have full powers to take decisions
  - 18.1.Transportation team
  - 18.2. Stock and store team
  - 18.3. Finance team
  - 18.4. Information and office documentation team
  - 18.5. Food and other relief items team
  - 18.6. Law and Order team
  - 18.7. Civil Society and International Organizations co-ordination team
- 19. Civil Society organizations: Get in touch with civil society organizations. Allot them areas or functions. Get them introduced to the field functionaries. Ask them to prepare a list of volunteers. Make a quick inventory of their resources. Contact UNICEF, UNDP, WFP, CARE, OXFAM, OSDMA, Action Aid and other international agencies and PSUs. Make a quick assessment of district needs and expectations from different agencies.
- 20. Press briefings: Press briefings play a very important role in disaster management. Daily press briefs will be issued at 1600 hours. Written information will be issued. Following format will be used.

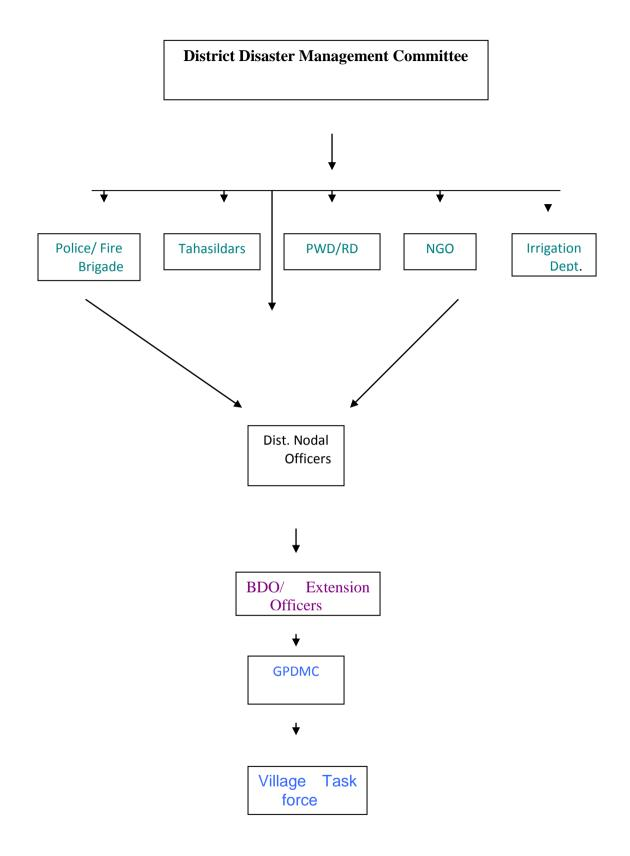
	District Press N		ss Note No. Dated:	
		Total	Affected	Remarks
1	Blocks / towns			
2	Villages			
3	Population			
4	Severely affected areas		<u> </u>	
5	Rescue measures			
6	Boats deployed			
7	Army/ Navy/ Coast Guard			
8	Police / Fire brigade			
9	Other agencies			
10	Exemplary events			
11	Relief measures	Qty	Villages covered	Days covered
12	Rice			
13	Chuda			
14	Other dry food			
15	Kerosene Oil			
16	Polythene sheets			
17	Tents			
18	Cattle feed			
19	Halogen tablets			
20	Medicines			
21	Air dropping sorties			
22	Casualties			
23	Missing reports			
24	Cattle death			
25	Civil Society Organisations		1	
26	Damage to property	Number	Approx Value	
27	Roads			

28	Embankment breaches		
29	Schools		
30	Other public buildings		
31	House damage		
32	Electrical installations		
33	Others		
34	Prospects in next 24 hours		
35	Message for people		
36	Other details	 	

- 21. Message to public over All India radio should be specific. Apart from the warning, it should include the following three points.
  - 21.1.Take shelter in nearest *pucca* building.
  - 21.2. Keep cattle tied in open spaces.
  - 21.3. Keep sufficient dry food.
- 22. Regularly contact R.D.C., S.R.C., Home Secretary, Revenue Secretary, PS / Secretary/ Additional Secretary to Chief Minister, Chief Secretary and Health Secretary.
- 23. Give written orders for identifying places for starting free kitchens. Issue clearance for 3 days.
- 24. Regularly check up <a href="http://www.npmoc.navy.mil/">http://www.npmoc.navy.mil/</a> jtwc.html and <a href="http://www.imd.ernet.in">www.imd.ernet.in</a> and other web sites.
- 25. Keep spare copies of district maps. Jurisdiction maps of all irrigation divisions shall be kept ready in good numbers.
- 26. Get mobile phones for Sub-Collector, Sadar, other officials and neighboring BDOs/ Tahasildars.
- 27. Contact State Bank of India for making available VSAT network in case of failure of all communication channels.

- 28. Contact Flood Cell.
- 29. Requisition all IB/ Rest sheds.
- 30. Requisition School / College for army / police forces.
- 31. Direct all field officers to hire generators and keep sufficient oil for running them.
- 32. Direct all police stations to keep spare batteries for VHF.
- 33. Looking at the onset of emergency and after making quick preparations, convene Emergency meeting of important official and non-official agencies. Give them clear instructions.
- 34. Make a duty roster of officials.

# **B. Evacuation, Search and Rescue Response**



# B. Evacuation, Search and Rescue:

Department	Evacuation, Search and Rescue Response Structure and System				
	Preparedness	Pre (after Warning)	During Disaster	Post Disaster	
District	Deployment of	Arrangement	Search group go	• Help the people	
Control	Police/Fire	of Power Boats and	around to search	return to their	
Room	Brigade for search	Rescue Kits and	and rescue left	original places /	
	and rescue.	equipments.	over or trapped	arrange temporary	
			people on the	shelters.	
	<ul> <li>Co-ordination with the</li> </ul>	Deployment	affected areas.		
	NCC/NSS/Civil	of Army / Fire			
	Defense/Rajya	Brigade / Police	Provision of		
	Sainik Board etc.	Personnel and	shelters for the		
	for rescue	Trained Volunteers	victims.		
	operation.	in the strategic	Provide medical		
		points.	help, if needed,		
	Ensure availability		and help them		
	of the rescue	Deployment of	reach nearest		
	materials.	Senior officers of	hospital		
		district to organize	Record keeping		
	<ul> <li>Prepare inventory of shelter places</li> </ul>	rescue operation.	and information		
	and map indicating		dissemination		
	the shelter		Control Room.		
	Centers.				
	Provide & arrange				
	Rescue kit at risk				
	areas				

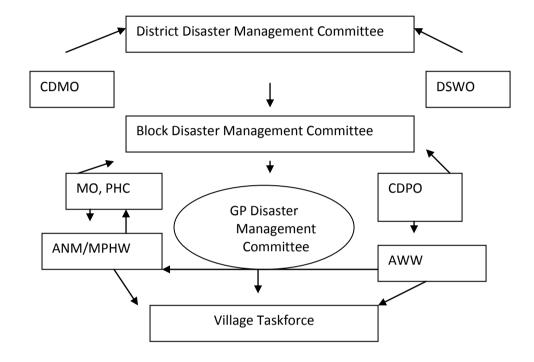
Police	Ensure	Deployment     Deployr	nent
	functioning of the	of police staff of police	e staff
	warning system.	at risk point at risk p	District/Block
	<ul> <li>Formation of</li> </ul>	Arrangement     Arrange	
	team	for the safety for the s	
		of property of of prope	
	<ul> <li>Delegation of</li> </ul>	the people. the peo	ple.
	areas	Arrange     Arrange	
	<ul> <li>Formation of</li> </ul>	rescue kits. rescue	kits. • Assist fire brigade
	zones/Sub-	Support Block     Support	Block personnel in their
	Zones	staff and staff and	d efforts
		volunteers voluntee	• Maintain law and
		during during	order situation
		evacuation evacuat	ion
		operation operatio	n
		Assist fire     Assist fi	re
		brigade brigade	
		personnel in personn	el in
		their efforts their eff	orts
		Maintain law     Maintain	ו law
		and order and ord	er
		situation situation	1
MVI	Identify and take	Meeting with the Provide re	quired Provide vehicle
	stalk of the	owners of the vehicles to	o the
	vehicles	vehicles block	
	present with	functionarie	S
	corresponding		
	owners		

Fire Brigade	Take stalk of all	Divide into teams in	•Deployment of fire	Support
	the equipments	coordination with	officials at risk point	District/Block
	(boats, motors,	the Dist. admn.	<ul> <li>Arrangement for the</li> </ul>	officials and
	life jackets ,	along with	safety of property of	volunteers during
	crane etc)	police,	<ul><li>the people.</li><li>Arrange rescue kits.</li></ul>	search and
	needed during	CD(Home) vol.	•Support admn	rescue
	the disaster	and get ready	officials and	operation
	and prepare	for	volunteers during	<ul> <li>Assist police / CD</li> </ul>
	for a mock drill.		evacuation operation	home vol.
	drin.		•Assist police , CD home personnel in	personnel in their
			their efforts	efforts
				<ul> <li>Maintain law</li> </ul>
				and order situation

David		- Danlar I		
Revenue	Holding of	Deployment	Search group     Assist police/ 0	CD
	natural	of Sub-	go around to home vol.	
	calamity	collectors/	rescue the left personnel in the	eir
	meeting in	Tahasildars/	over people in efforts	
	the month	RIs and other	the risk areas  • Maintain law an	nd
	of May and	supporting	Arrangement order situation	
	October.	staffs to	of boats and	
	<ul> <li>Joint</li> </ul>	assist in	transports for	
	inspection	rescue	the web are	
	Formation	operation	stranded in	
	of	Propagation	collaboration	
	Zones/Sub	for evacuation	with block	
	-Zones	Arrange	administration	
	Review	rescue kits	∕ police∕ fire	
	progress		brigade ⁄	
			volunteers	
			Reporting	
			casualties /	
			missing	
			persons	
			Maintenance	
			of law and	
			order being	
			local	
			magistrate	
Medical	List out the	Arrangement	Coordination     Coordination	tion
	staff with	of medical	with search & with searc	ch &
	contact	help for the		team
	address	rescued		edical
	Stock	∕injured	help for the help for	
	position of	persons	rescued rescued	
	the sub-	porocito	/injured /injured	
	center and		persons persons	
	PHC/AWCs		persons persons	
	FIIC/AWCS			

Saline and	Holding of	Coordination     Coordination	Coordination
Embankment	natural	with Search with Search	with Search
/ PWD/	calamity	& rescue & rescue	& rescue
RD	meeting in	team in for team in for	team in for
	the month		rescue &
	of May and		
	October	guarding of guarding of	guarding of
	Awareness	vulnerable vulnerable	vulnerable
	generation	pockets pockets	pockets
	Formation		
	of		
	Zones/Sub		
	-zones		
NGO/	<ul> <li>IEC activities on</li> </ul>	Assist     Search group go	Coordination
Volunteer	disaster	District/Block around to search and	with search &
	management	Administration rescue left over or	rescue team
	Community	in arranging trapped people on	of medical
	mobilization	Power Boats, the affected areas.	help for the
	• Ensure regular	Country Boats • Provision of shelters	rescued
	meeting of NGO	and Rescue for the victims.	∕injured
	co-ordination cell	Kits and • Provide medical help,	persons
	Disseminate all	equipments. if needed, transport	
	government aided	Deployment to nearby health	
	programme to the	of Trained centres	
	community	Volunteers in • Record keeping and	
	Ensure regular	the strategic information	
	mock drill	points. dissemination to	
	Ensure regular	Assist district / Block	
	bleaching / use of	District/Block Control Room.	
	disinfectants in the	Administration	
	drinking water	and field	
	sources	officials to	
	Organize	organize	
	workshops	rescue	
	seminar	operation	
	meeting/training		
	on community		
	based disaster		
	management		

#### First aid & Health Services

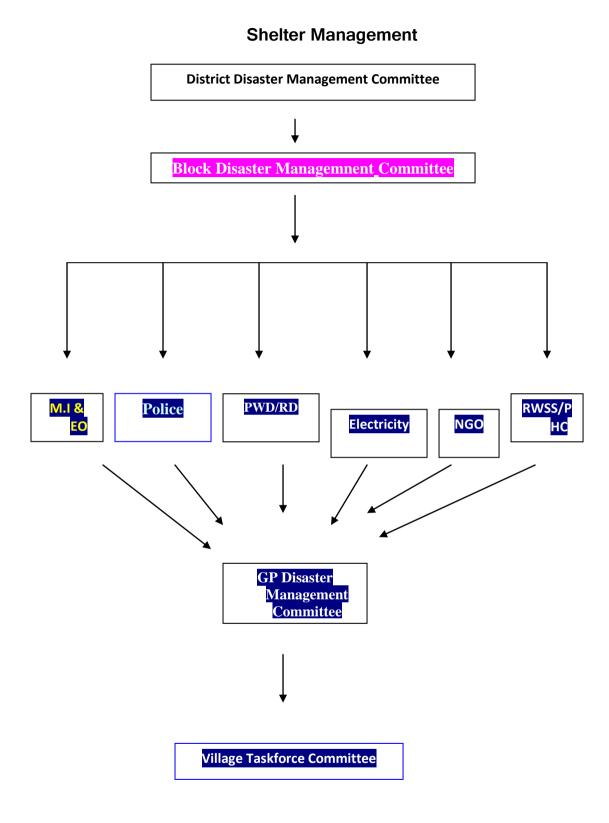


Departments	C: N	ledical Aid - Resp	onse System	
	Preparedness	Pre (after	During	Post
		warning)		
CDMO	Deployment of Medical staff	Deployment of	Deployment of	• Co-
	<ul> <li>Stock pilling of Life saving</li> </ul>	staffs in their	staffs in the cut	ordination
	drugs/ORS	respective areas	off areas with	deployment of
	packets/Halogen tablets.	with medicines.	medicine.	outside medical/
	Treatment and	Check the stock	Check the stock	Paramedical staff
	Transportation of the injured	and collect the	and collect the	and members of
	Public Awareness to stop the	required stock from	required stock	NGOs/ INGOs
	outbreak of epidemics.	district office	from district	charitable
	Disease surveillance and	Arrange emergency	office.	organizations
	transmission of reports to the	room ready with all	<ul> <li>Delegation of</li> </ul>	Check the
	higher authorities on a daily	equipments and	duty at PHC for	stock and collect
	basis.	staff	24 hours	the required from
	Vaccination	<ul> <li>Delegation of duty</li> </ul>	services	district office.
	Constitute mobile teams and	at PHC for 24	<ul> <li>Meeting with the</li> </ul>	Arrangemei
	regular visit to the worst	hours services	volunteers and	t of medical help
	affected areas.	<ul> <li>Meeting with the</li> </ul>	distribution of	for the needy.
	Dis-infection of Drinking	volunteers/	work as per the	Treatment
	water sources.	ANM/AWW and	need	of emergency
	Identification of site operation	distribution of work		cases and
	camps.	as per the need		provision will be
	<ul> <li>To obtain/transmit</li> </ul>			made to transfer
	information on natural			the acute cases
	calamities to District Control			to V.S.S Medical
	Room.			college,Burla if
				necessary
	<ul> <li>Advance inoculation</li> </ul>			,
	programme in the			
	flood/Cyclone prone areas.			
	<ul> <li>Arrangement of</li> </ul>			
	fodder/medicines for the			
	animals			
	Vaccination, Cite operation			
	camps, Carcasses disposal			
	camps, Carcasses uispusdi			

District Administration• Coordinate with CDMO, Health department to carry out the preparedness as cited aboveDeployment of senior officials to coordinateNGO/ Volunteers• IEC activities on disaster management• Facilitate that• Provide information of evacueesNGO/ Volunteers• IEC activities on disaster management• Facilitate that• Provide information of evacueesNGO/ Volunteers• IEC activities on disaster management• Facilitate that• ProvideNGO/ • Community mobilization • Ensure regular meeting of NGO co-ordination cell• Facilitate that• Provide information of evacuees• Disseminate all government aided programme to the community• Ensure regular mock drill • Ensure regular mock drill • Ensure regular bleaching / use of disinfectants in the drinking water sources• Ensure status affected areas with the help of volunteers.• Organize workshops seminar meeting/training on community based disaster management• Ensure proper treatment of the victims or injured.• Long term mitigation• Long term mitigation• Ensure • Charitable	
VolunteersmanagementMedical andinformation of• Community mobilizationPara Medicalevacuees• Ensure regular meeting ofStaffs aresheltered inNGO co-ordination cellavailable indifferent locations• Disseminate all governmenttheirto the medicalaided programme to therespectiveteam.communityvillages.• Ensure medicines• Ensure regular mock drill• Ensure statusare reached to the• Ensure regular bleaching /of medicineaffected areasuse of disinfectants in thestockwith the help ofdrinking water sources• Organize workshops• Ensure proper• Organize mothy based- Ensure propertreatment of theon community based- Ensure injured.• Facilitate• Long term mitigation- EnsureCharitable	
strategies       Organizations         work hand in hand       with UPHC         Medical Team.       Arrange transport         both road and       water ways to the         outside medical       team and         volunteers, if       required	<ul> <li>Facilitate and Co- ordinate village task forces/CBG s Institution reach the spot without any bottlenecks</li> <li>Record keeping.</li> <li>Inform PHO to take immediate action and seek the support of District Administratt on if any epidemic is noticed</li> </ul>

# D. Carcass/Dead bodies disposal

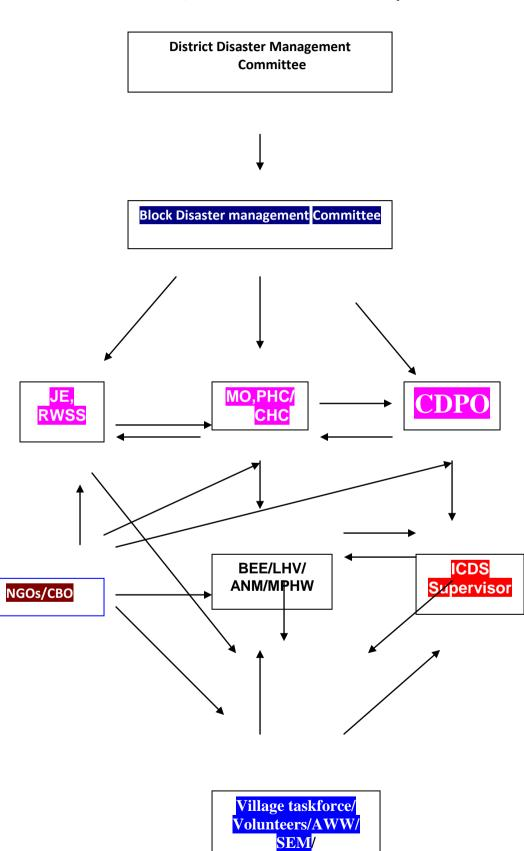
Departments	Preparedness	Pre (after	During	Post
		warning)		
CDVO	Ensure the	Ensure the	<ul> <li>Carry out the</li> </ul>	Provide salt to
	stock of salt,	stock of salt,	carcass	the District / Block /
	kerosene, thin	kerosene, thin	disposal	NGO/GP volunteers
	cloth,	cloth,	along with	*.Registration of
	bleaching	bleaching	the local	deaths and issuing
	powder and	powder and	volunteers	of death
	other	other		certificates
	necessary	necessary		
	materials	materials		
	required	required		
District/	• Train	Ensure the	Mobilise the	Mobilise the
Block/Gram	volunteers in	volunteers	volunteers	volunteers
Panchayat	District, Block	are		<ul> <li>Disposal of carcass</li> </ul>
and NGO	, GP &	prepared for		by burning or
	Village level	the work		embedding



SI.	Departments				
		E .Shelter Mana	gement - Respor	nse System	
		Preparedness	Pre (after Warning)	During	Post
1.	Dist Admin.	<ul> <li>Identification of Shelter/Temporary shelter in elevated places and arrangement of tents etc.</li> <li>Arrangement of Food/Drinking water /Medicine in the shelter places.</li> <li>Person's allocation for each shelter.</li> <li>Arrangement of transportation</li> <li>Arrangement for safe shelter for animals</li> <li>Provision of electricity to the identified shelters</li> </ul>	<ul> <li>⇒ Arrangement of</li> <li>Food / Drinking</li> <li>water / Medicine in the</li> <li>shelter places.</li> <li>⇒ Person's</li> <li>allocation for each</li> <li>shelter.</li> <li>⇒ Arrangement of</li> <li>transportation</li> <li>⇒ Arrangement for</li> <li>safe shelter for animals</li> <li>⇒ Provision of</li> <li>electricity to the identified</li> <li>shelters</li> <li>⇒ Deployment of</li> <li>Police Personnel</li> <li>⇒ Temporary</li> <li>supply of safe drinking</li> <li>water</li> </ul>	<ul> <li>Make arrangement not to allow any body to go out side</li> <li>Maintain record of every activities</li> <li>Sharing of information about the weather conditions</li> <li>Supply of dry food &amp; water</li> <li>Keep environment clean</li> <li>Provide fodder</li> <li>water to the animals</li> </ul>	<ul> <li>Free kitchen for all</li> <li>Distribute relief at the shelter and keep record</li> <li>Replenish food as per the bens</li> <li>Help evacuees to go to their houses</li> <li>Clean safe place</li> </ul>
2.	Police	<ul> <li>Ensure functioning of the warning system.</li> <li>Formation of team</li> <li>Delegation of areas</li> <li>Formation of zones/Sub-Zones</li> </ul>	<ul> <li>Deployment of police staff at risk point</li> <li>Arrangement for the safety of property of the people</li> <li>Arrange rescue kits</li> <li>Support staff and volunteers during evacuation operation</li> <li>Assist fire brigade personnel in their efforts</li> <li>Maintain law and order situation</li> </ul>	<ul> <li>Deploy</li> <li>Constables / Home</li> <li>Guards to different</li> <li>flood / cyclone</li> <li>shelters</li> <li>Maintenanc</li> <li>e of law and order</li> <li>Arrangeme</li> <li>nt of police</li> <li>personnel for the</li> <li>safeguard of the</li> <li>shifted marooned</li> <li>families</li> </ul>	Arrangement of police personnel for safeguard of the members of the shifted family

3.       Electricity         4.       RWS&S	<ul> <li>Regular identification of faults</li> <li>Regular checking and repair of weak points/Transformers</li> <li>Stockpiling of equipments/ accessories</li> <li>Installation of tube-wells</li> <li>Site visit and report preParagraphtion</li> <li>Awareness generation for using bleaching</li> <li>Helping BDO during emergency</li> <li>Supply of drinking water during emergency</li> <li>Site selection and water test in Pallasuni (BBSR)</li> <li>Collection and storing of K- 018H2s test stripe, bottle, bleaching, halogen tablets, tube well accessories</li> </ul>	<ul> <li>Arrangement of uninterrupted power supply at the temporary shelters</li> <li>Installation of emergency tube- well/tankers near the shelter sites</li> <li>Bleaching/disinfect ions of drinking water sources</li> <li>Supply of halogen tablets</li> </ul>	uninterrupted power supply at the temporary shelters Supply of drinking water Supply of poly pack containing safe drinking water Distribution of halogen tablets Informing community particularly the evacuees regarding use of safe drinking	estoration of power supply at all the shelters Withdrawal of temporary tube- well installed near shelter sites • Use of bleaching powder
5. Medical		<ul> <li>Provision of medicine and deployment of Para medical staff</li> <li>Provision of medical help to the needy</li> <li>Provision of Halogen Tablets and use of Disinfectants for the temporary latrines</li> </ul>		Take Precautionary measures to avoid any outbreak of epidemic

6. PWD& RD	<ul> <li>Identification of weak-points</li> <li>Repair of weak roads/structures/ca nals before hazard season</li> <li>Stockpiling of building material</li> <li>Arrangement of equipments for road clearance</li> </ul>	<ul> <li>Repair of approach roads/ structures/ canals leading to shelters</li> <li>Stalk piling of building materials</li> </ul>	<ul> <li>Damage         <ul> <li>assessment and</li> <li>report</li> <li>preliminary</li> <li>Repairing of</li> <li>affected /</li> <li>damaged</li> <li>government</li> <li>building</li> <li>structure</li> </ul> </li> <li>Clearance of</li> <li>debris to</li> <li>reinstall</li> <li>communication</li> </ul>
8. NGO/ Volunteers	<ul> <li>IEC activities on disaster management</li> <li>Community mobilization</li> <li>Ensure regular meeting of NGO co-ordination cell</li> <li>Disseminate all government aided programme to the community</li> <li>Ensure regular mock drill</li> <li>Ensure regular bleaching / use of disinfectants</li> </ul>	of the identified flood shelters for the evacuees and hand over the shelter management charge DPC. • Arrange for temporary shelters, if required • Provision of	<ul> <li>Ensure</li> <li>proper</li> <li>people are back</li> <li>to their home</li> <li>ent of</li> <li>In case</li> <li>houses are fully</li> <li>shelters by</li> <li>collapsed / swept</li> <li>away, arrange</li> <li>task</li> <li>tents for</li> <li>Force</li> <li>Keep daily</li> <li>situational</li> <li>/ status</li> <li>report</li> <li>Ensure</li> <li>registratio</li> <li>n of the</li> <li>evacuated</li> <li>people</li> <li>sheltered</li> </ul>

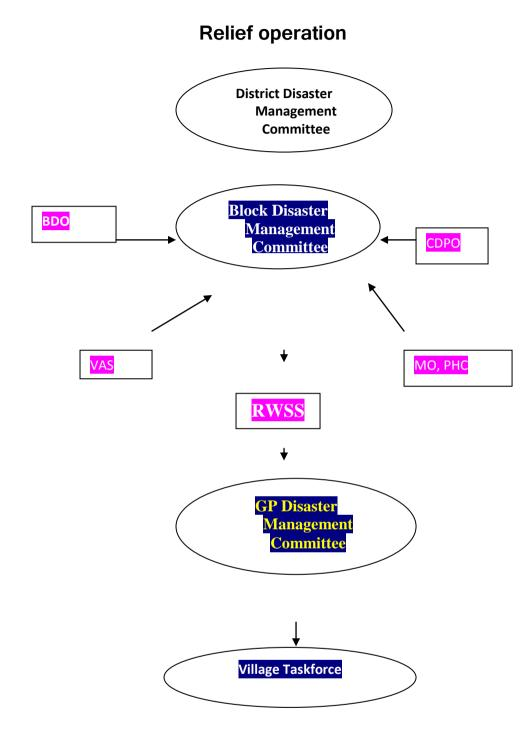


## Health ,Water and Sanitation Response

SI	Departments	F.Health and Sanitation Response System							
no		Preparedness	Pre (after Warning)	During	Post				
1.	CDMO	<ul> <li>List out the staff with contact address</li> <li>Stock position of the sub-center and PHC/AWCs</li> <li>Prepare the plan and indent for stock</li> <li>Train Para-medical staff/ ANMs / male health workers / volunteers/task forces/ Anganwadi workers for use and providing minimum health services to the community.</li> <li>Arrange for mobile health unit for inaccessible areas</li> <li>DDC at village level</li> </ul>	<ul> <li>Disinfections of drinking water sources</li> <li>IEC activities regarding safe drinking water, disposal of human and animal wastes</li> <li>Check the stock and collect the required stock from district office</li> <li>Arrange emergency room ready with all equipments and Staff</li> </ul>	Deployment of medical & paramedical staff at the affected sites in the form of medical camps	<ul> <li>Disinfections of drinking water sources</li> <li>IEC activities regarding safe drinking water, disposal of human and animal wastes</li> <li>Check the stock and collect the required stock from district office</li> <li>Arrange emergency room ready with all equipments and Staff</li> </ul>				
		<ul> <li>Health awareness</li> <li>campaign</li> </ul>							

2	Executive	<ul> <li>Installation of tube-</li> </ul>	Lab-testing of	Lab-testing of	Checking/was
	Engineer,	wells	drinking water if	drinking water	hing/repairing
	RWS&S	<ul> <li>Site visit and report</li> </ul>	necessary	if necessary	of tube-wells
	10000	preparation	Bleaching of	Sticking red	to put it back
		<ul> <li>Awareness generation</li> </ul>	drinking water	and green	to its normal
		for using bleaching	sources	stickers	condition
		<ul> <li>Helping BDO during</li> </ul>	Aware community	respectively for	
		emergency	regarding to use	the polluted	
		<ul> <li>Supply of drinking</li> </ul>	safe drinking water	and safe	
		water during emergency		drinking water	
		<ul> <li>Site selection and</li> </ul>		sources	
		water test in Pallasuni		especially tube	
		(BBSR)		wells	
				Bleaching of	
				drinking water	
				sources	

NGO/	<ul> <li>IEC activities on</li> </ul>	•	IEC activities on	•	Community	٠	Disinfections of
Volunteers	disaster management		disaster		mobilization		drinking water
	Community mobilization		management	•	Disseminate all		sources taking
	• Ensure regular meeting	•	Community		government		steps to check
	of NGO co-ordination		mobilization		aided		any possibility
	cell	•	Ensure regular		programme to		of spreading
	Disseminate all		meeting of NGO co-		the community		any epidemics
	government aided		ordination cell	•	Help the		in the
	programme to the	•	Disseminate all		community for		community
	community		government aided		taking		
	• Ensure regular mock		programme to the		precaution		
	drill		community		needed for		
	• Ensure regular	•	Ensure regular		drinking pure		
	bleaching / use of		mock drill		drinking water		
	disinfectants in the	•	Ensure regular		and proper		
	drinking water sources		bleaching / use of		health &		
	<ul> <li>Organize workshops</li> </ul>		disinfectants in the		sanitation		
	seminar		drinking water		measures.		
	meeting/training on		sources				
	community based						
	disaster management						
	<ul> <li>Long term mitigation</li> </ul>						
	strategies						
	NGO/ Volunteers	Volunteers       disaster management         • Community mobilization         • Ensure regular meeting of NGO co-ordination cell         • Disseminate all government aided programme to the community         • Ensure regular mock drill         • Ensure regular mock drill         • Ensure regular bleaching / use of disinfectants in the drinking water sources         • Organize workshops seminar meeting/training on community based disaster management	Volunteers       disaster management         • Community mobilization       • Ensure regular meeting         • Ensure regular meeting       •         of NGO co-ordination       •         cell       •         • Disseminate all       government aided         programme to the       •         community       • Ensure regular mock         drill       • Ensure regular         • Ensure regular       •         bleaching / use of       disinfectants in the         drinking water sources       • Organize workshops         seminar       meeting/training on         community based       disaster management         tong term mitigation       • Long term mitigation	Volunteers       disaster management       disaster         • Community mobilization       • Ensure regular meeting       • Community         • Ensure regular meeting       • Community       mobilization         • Origonize all       • Ensure regular       • Ensure regular         • Disseminate all       meeting of NGO co-       ordination cell         • Disseminate all       government aided       programme to the       ordination cell         • Ensure regular mock       drill       community       ensure regular         • Ensure regular mock       programme to the       community       ensure regular         • Ensure regular       • Ensure regular       • Ensure regular       mock drill         • Ensure regular       • Ensure regular       • Ensure regular       mock drill         • Ensure regular       • Ensure regular       bleaching / use of       disinfectants in the       disinfectants in the         • Organize workshops       sources       ordinking water       sources         • Organize management       • Long term mitigation       sources	Volunteers       disaster management       disaster         • Community mobilization       • Community         • Ensure regular meeting       • Community         of NGO co-ordination       • Ensure regular         cell       • Ensure regular         • Disseminate all       meeting of NGO co-         government aided       ordination cell         programme to the       • Disseminate all         community       government aided         programme to the       community         • Ensure regular mock       programme to the         community       • Ensure regular         • Ensure regular       • Ensure regular         bleaching / use of       mock drill         disinfectants in the       ensure regular         bleaching / use of       disinfectants in the         of Organize workshops       seminar         seminar       meeting/training on         community based       disaster management         • Long term mitigation       use of	Volunteers       disaster management       disaster       mobilization         • Community mobilization       management       • Disseminate all         • Ensure regular meeting       • Community       government         of NGO co-ordination       mobilization       aided         cell       • Ensure regular       meeting of NGO co-         • Disseminate all       meeting of NGO co-       the community         government aided       ordination cell       • Help the         community       government aided       programme to the         community       government aided       precaution         needed for       taking       precaution         ensure regular       • Ensure regular       ensure regular         of inking water sources       bleaching / use of       drinking water         organize workshops       disinfectants in the       ensure regular       health &         organize workshops       sources       sources       measures.         weating / training on       sources       community based       measures.         disaster management       • Long term mitigation       isaster       measures.	Volunteers       disaster management       disaster       mobilization         • Community mobilization       management       • Disseminate all         • Ensure regular meeting       • Community       government         of NGO co-ordination       cell       • Ensure regular       mobilization         • Disseminate all       • Ensure regular       programme to         • Disseminate all       ordination cell       • Help the         • Disseminate all       government aided       ordination cell       • Help the         rcommunity       government aided       programme to the       Disseminate all       community for         government       aided       taking       precaution         • Ensure regular mock       government aided       taking         • Ensure regular       • Ensure regular       ordinaking pure         bleaching / use of       mock drill       drinking water         disinfectants in the       Ensure regular       health &         • Organize workshops       seminar       disinfectants in the       sanitation         governent       disaster management       sources       isautation         • Long term mitigation       isauter       sources       isautation



S	Deparments	G.Relief Operation - Response						
No								
		Preparedness	Pre (after Warning)	During	Post			
1.	Dist.	⇔Deployment	Assessment of Block	Arrangement /				
	Admin.	of vehicles	wise/GP & village wise	requisition of Police/	<ul> <li>Declaration of</li> </ul>			
		⇔Procurement	requirement of	Para-military / Home	the area affected			
		and	emergent relief in	guards / CRPF	by flood.			
		transportation of Relief materials to	view of population	Jawans to protect	<ul> <li>Closer of Govt.</li> </ul>			
			(adult / children) and	and facilitate	relief work , as			
			parameters of ORC and	uninterrupted relief	per the ORC &			
		affected pockets/areas	block's requirement .	supply and	SRC			
		/ people	Identification	distribution	<ul> <li>Facilitate INGOs</li> </ul>			
		⇔Arrangement of	of district level & block	Liaison with INGOs /	/ NGOs and /			
		free kitchen in	level officers to remain	NGOs/	or private			
		the shelter	in charge of storage	OSDMA/SRC to	individuals to			
		camps &	godowns /	mobilize relief items	continue relief			
		affected areas.	transportation and	and enlisting of their	operations of			
		⇔Assigning of	distribution of emergent	relief measures.	their own.			
		free kitchen in	relief.	<ul> <li>Grant emergency</li> </ul>	<ul> <li>Daily situation</li> </ul>			
		the shelter	Ceasing of foods	relief to all the	rteport to Govt			
		camps affected areas.	stuff and other essential	marooned people	<ul> <li>Keeping record</li> </ul>			
		⇔Assigning	items available in Cuttac	and organize relief	of damages			
		responsibilities	Malgodown	camps .	done to home ,			
		to officials for	Make requisition	Organize free kitchen	individual			
		distribution of	transport vehicles and	centers in the	person, dead			
		emergent	county boats for supply o	distressed areas with	and missing			
		relief/running	relief items.	the support of Sub-	persons and			
		of free kitchen.	<ul> <li>Purchase,</li> </ul>	Collector, BDMC ,	assist Tahasildar			
		⇔Coordinating	organize or mobilize	GPDMC & NGOs for	to pay legitimate			
		with the civil	emergent relief and	the marooned people	compensation			
		society	stockpiling of emergent		<ul> <li>Opening of PDS</li> </ul>			
		organizations / PSUs and UN	relief in the remote st	<ul> <li>Provision of basic</li> </ul>	outlets to start			
		agencies for	areas to be co-ordinated		their normal			
		continued relief	with Tahsildars/Sub-	drinking water,	activities and			
		operation	collectors/BDOs	sanitation and public	also ensure			
		⇔Monitoring						

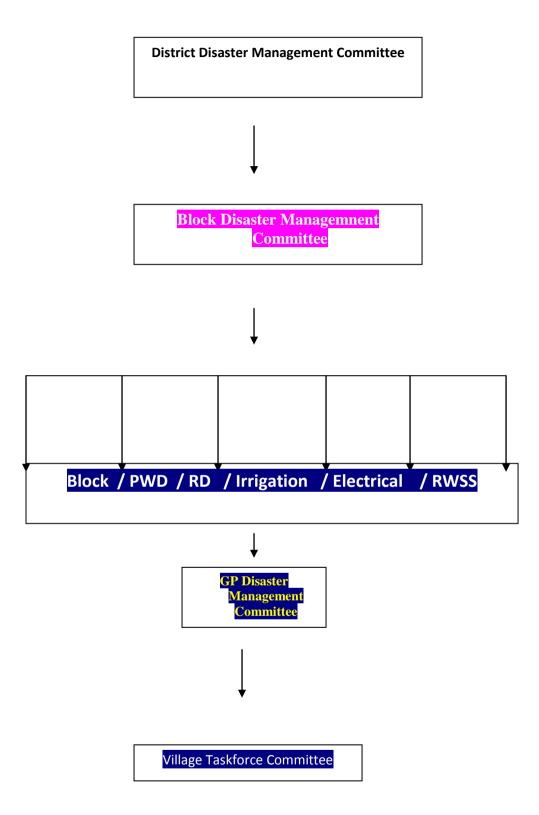
<ul> <li>Stor</li> </ul>	ck piling of	health care.	that no
		Sub-Collector/	malpractice is
		Tahsildar/BDO to	done by the
			-
with CDVC		arrange for	trades , taking
		documentation /	advantage of the
of tents, m		record of relief items	prevailing
kerosene o	oil in the	received from various	situation .
strategic po	oints.	agencies /	<ul> <li>Facilitate food</li> </ul>
• Coll	lector will	stockpiled / supplied	for work
remain in c	charge of all	remaining balance	programme by
relief opera	ation	etc., and report to	GO and NGOs.
		Dist admn	Commencement
	•	Making necessary	of agricultural
		arrangement or seek	activities,
		the help of state	desiltation , re
		Govt. to organize Air	sowing etc.
		Dropping in flood	<ul> <li>Encourage</li> </ul>
		pockets for the	NGOs to go for
		marooned villages,	agriculture
		flood shelters .	rehabilitation
	•	Organise cattle	programme .
		camps , if necessary	<ul> <li>Organise heath</li> </ul>
		, provide veterinary	programme both
		care , fodder and	for people and
		cattle feed to the	animals by
		affected animals.	INGOs / NGOs
	•	A card system	/ Charitable
		according to the	Organisations
		_	<ul> <li>Meeting with all</li> </ul>
		persons should be	stake holders
		introduced for smooth	and taking note
		operation of relief	of the lessons
		Submission of daily	learnt as a
		-	
		situation reports to	reference for
		Govt. and	making future
		disseminate to mass	development in

		media to avoid	the District
		confusion and	disaster
		rumors.	Management
		• If necessary,	Plan.
		labourers may be	
		hired to make off /	
		on load relief items.	
		<ul> <li>Facilitate visits of</li> </ul>	
		VIPs in the flood-	
		affected areas.	

2.	СДМО	• List out the	•	Stock pilling of	Provision of	Stop the relief
		staff with		medicines	temporary	activities
		contact		/disinfectants in	medical relief	doundoo
		address		the risk prone	Centers	
		<ul> <li>Stock position</li> </ul>		areas	<ul> <li>Distribution of</li> </ul>	
		of the sub-	•	Maintenance of	medicines and	
		center and		Stock Register	halogen tablets	
		PHC/AWCs			<ul> <li>Treatment of the</li> </ul>	
		<ul> <li>Prepare the</li> </ul>			victims and daily	
		plan and indent			report to PHC	
		for stock			control room	
3.	RWS&S	Installation of	•	Supply of	Supply safe	Supply safe
5.	RWSdS	tube-wells		drinking water	drinking water in	drinking water
		<ul> <li>Site visit and</li> </ul>	•	Supply of poly	the poly packs to	to people
		report		pack containing	people	<ul> <li>Distribution of</li> </ul>
		preparation		safe drinking	<ul> <li>Distribution of</li> </ul>	halogen tablets
		Awareness		water	halogen tablets	
		generation for	•	Distribution of	Informing	
		using bleaching		halogen tablets	community	
		Helping BDO	•	Informing	particularly the	
		during		community	evacuees	
		emergency		particularly the	regarding use of	
		Supply of		evacuees	safe drinking	
		drinking water		regarding use of	water	
		during		safe drinking		
		emergency		water		
		<ul> <li>Site selection</li> </ul>				
		and water test				
		in Pallasuni				
		(BBSR)				
		Collection and				
		storing of K-				
		018H2s test				
		stripe, bottle,				
		bleaching,				
		halogen				
		tablets, tube				
		well				
		accessories				
				74		

4.	NGO/	IEC activities	•	Assist government	•	Assist	•	Organize or
	Volunteer	on disaster		personnel in charge		government		facilitate CBOs
		management		of storage Godowns		personnel in		or private
		Community		/ transportation and		charge of		individuals to
		mobilization		distribution of		storage		continue relief
		• Ensure regular		emergent relief.		Godowns /		operations
		meeting of	•	Motivate communities		transportation		and/or free
		NGO co-		to store food stuff and		and distribution		kitchen
		ordination cell		other essential items		of emergent		Centers.
		Disseminate all		in safer places for the		relief.	•	Keeping record
		government		emergency period	•	Motivate		of damages
		aided	•	Assist VAS in stock		communities to		done to home,
		programme to		piling of fodder in the		store food stuff		individual
		the community		risk prone areas.		and other		person, dead
		• Ensure regular	•	Ensure stock piling of		essential items		and missing
		mock drill		tents, medicines, &		in safer places		persons and
				kerosene oil		for the		assist
						emergency		Tahasildars to
						period		pay legitimate
					•	Assist VAS in		compensation.
						stock piling of	•	Ensure that the
						fodder in the		traders, taking
						risk prone		advantage of
						areas.		the prevailing
					•	Ensure stock		situation, do no
						piling of tents,		malpractice.
						medicines, &		
						kerosene oil		

## Infrastructure Restoration



## H. Infrastructure Restoration

Department	RD	Irrigation	Electrical	RWS&S
Department Preparedness	RD Identification of weak- points Repair of weak roads/structu res/canals before hazard season Stockpiling of building material Arrangement of equipments for road clearance	<ul> <li>Irrigation</li> <li>Holding of natural calamity meeting in the month of May and October</li> <li>Awareness generation</li> <li>Formation of Zones/Sub-zones</li> <li>Review progress</li> <li>Provision/ arrangement of sand bags in risk prone area</li> <li>Equipments to be ready</li> <li>Formation of team</li> <li>Arrangement of vehicle</li> <li>Delegation of areas</li> </ul>	<ul> <li>Electrical</li> <li>Regular identification of faults</li> <li>Regular checking and repair of weak points/Transformers</li> <li>Stockpiling of equipments/ accessories</li> <li>Skill development training/orientation</li> <li>Precautions/protectio ns near high voltage electric equipments installed</li> <li>Stopping illegal consumption of electricity</li> </ul>	RWS&S <ul> <li>Installation of tube-wells</li> <li>Site visit and report preparation</li> <li>Awareness generation for using bleaching</li> <li>Helping BDO during emergency</li> <li>Supply of drinking water during emergency</li> <li>Site selection and water test in Pallasuni (BBSR)</li> </ul>
Pre (after warning)	<ul> <li>Retrofitting and repairing of weak government buildings/stru ctures</li> <li>Repairing of road network</li> </ul>	<ul> <li>Guarding         vulnerable roads         and embankments</li> <li>Repairing piping         and seepages         found in vulnerable         points.         Arrangement of         materials for repair         of roads and         breaches in the         embankment for         post disaster         operation</li> </ul>	<ul> <li>Replacement of weak electric poles/wires</li> <li>Checking and correcting private connections</li> <li>Stockpiling of necessary equipments and accessories</li> </ul>	<ul> <li>Checking, repairing and construction of tube-wells</li> <li>Stock pilling of accessories</li> </ul>

During				
During		Guarding		
		vulnerable roads		
		and embankments		
		<ul> <li>Repairing piping</li> </ul>		
		and seepages		
		found in vulnerable		
		points.		
		Arrangement of		
		materials for repair		
		of roads and		
		breaches in the		
		embankment for		
		post disaster		
		operation		
Post	Damage		Uninterrupted power	Checking/wash
	assessment and		supply to the	ing/repairing of
	report		Medical/Block	tube-wells to
	preparation		Office and other	put it back to its
	Repairing of		Important institutes	normal
	affected/		Damage assessment	condition
	damaged		and transmission of	
	government		the same to higher	
	building		authorities	
	structure		Quick	
	Clearance of		installation/repair of	
	debris to		damaged	
	reinstall		infrastructures	
	communication			
	<u> </u>			

# **CHECK LIST**

#### **Check List for Control Room**

Activities	Pre Disaster	During	Post
		Disaster	Disaster
Assignment of Duty	N	$\checkmark$	$\checkmark$
Maintain inventory of resources	$\sqrt[n]{\sqrt{1}}$		
Identification of Weak and vulnerable points			
Proper setting up of the control room		.1	
Provide information who need it	$\sqrt[n]{1}$	$\sqrt[n]{\sqrt{2}}$	
Service division and assign duties	$\checkmark$		$\sqrt[n]{\sqrt{2}}$
Receive information on a routine basis and	2	V	
record	v		
Receive preparedness report from various	$\checkmark$		
relevant dept.	,	$\checkmark$	
Basing on the reports feedback to the state	$\checkmark$		$\checkmark$
authority and others		$\checkmark$	
Vulnerable area map displayed			
Imp. Phone numbers			

## CHECKLIST FOR VARIOUS DEPARTMENT

### Collector and District Magistrate:

Activities	Pre Disaster	During	Post
		Disaster	Disaster
<ul> <li>Vulnerable and risk assessment map</li> </ul>	<u>م</u>		
<ul> <li>Cut off areas with safe route map</li> </ul>	<b>ネ</b>	$\checkmark$	
<ul> <li>Storing facilities</li> </ul>	$\checkmark$		
<ul> <li>List of dealers for food</li> </ul>	\ √		
<ul> <li>List of volunteers</li> </ul>	$\checkmark$	I	
<ul> <li>Control room set up</li> </ul>	1	$\frac{1}{\sqrt{2}}$	
<ul> <li>Boat and transportation for rescue</li> </ul>	$\sqrt{1}$		
<ul> <li>Transportation for food supply</li> </ul>			
<ul> <li>Pre-positioning of staff</li> </ul>	<u>ب</u>		
<ul> <li>Site operation centers/staff</li> </ul>	$\checkmark$		
<ul> <li>Evacuation and rescue of people</li> </ul>	,		
<ul> <li>Coordination and linkage</li> </ul>	$\checkmark$		$\checkmark$
<ul> <li>Damage assessment</li> </ul>			
<ul> <li>Address and telephone list</li> </ul>			
<ul> <li>Alternative communication system</li> </ul>		N	
<ul> <li>Pulling resources from out side if</li> </ul>			
required			
<ul> <li>Having network with neighboring</li> </ul>			
districts			

## CDMO

Activities	Pre	During	Post
	Disaster	Disaster	Disaster
<ul> <li>Stock position of live saving drugs,</li> </ul>	$\checkmark$		
ORS, IV fluids and other equipment	1		
<ul> <li>Distribution of ORS, Halogen to field</li> </ul>	N	$\checkmark$	
areas	$\checkmark$		
<ul> <li>List of contact address of field staff</li> </ul>	$\checkmark$		
<ul> <li>List of volunteers</li> </ul>	$\overline{\mathbf{v}}$		
<ul> <li>List of DDC/ AWW</li> </ul>			
<ul> <li>List of epidemic/risk prone areas</li> </ul>			
<ul> <li>List of site operation areas</li> </ul>	$\sqrt{1}$		
<ul> <li>Mobile heath unit</li> </ul>			
<ul> <li>List of Dist. / health control rooms</li> </ul>			
<ul> <li>List of private and local doctor</li> </ul>			
<ul> <li>Awareness through propagation of</li> </ul>			
healthy practices during the disaster			
time	$\sqrt{1}$		
<ul> <li>Trained the District/Block/GP/village</li> </ul>	,	I	
taskforces on use of medicine and first		N	
aid			$\checkmark$
<ul> <li>Daily disease report collection and</li> </ul>			
analysis			
<ul> <li>Preventive measures</li> </ul>			
<ul> <li>Taking help of others/dist</li> </ul>			

### **Executive Engineer Irrigation**

Activities	Pre	During Disaster	Post
	Disaster		Disaster
<ul> <li>Stock piling of repair materials like</li> </ul>	$\checkmark$		
sand, bags, bamboo at vulnerable			
points [Place name]etc.	,		
<ul> <li>Provision of guarding of weak points</li> </ul>	N √	$\checkmark$	
<ul> <li>List of volunteers</li> </ul>	$\checkmark$	1	
<ul> <li>Taking help of community for</li> </ul>		N	
maintenance of the embankments	N	$\checkmark$	
<ul> <li>Taking proper measures for protecting</li> </ul>	$\checkmark$		
the weak points		$\checkmark$	
<ul> <li>Co-ordinating with others</li> </ul>			$\checkmark$

### **District Agriculture Officer**

Ac	tivities	Pre Disaster	During	Post
			Disaster	Disaster
•	List of different areas to be affected by	$\checkmark$		
	different hazards	.1		
•	Crop pattern with land holding	N √		
•	List of irrigation points with status			
•	Alternative crop	v		$\checkmark$
•	Trained for food preservation and			
	protection			.1
•	Assessment of damage	$\checkmark$		N
•	Provision of seeds and others			
•	Helping in raising of community nursery			
	for seedling/sapling	$\sqrt{1}$		$\checkmark$
•	Crop insurance	•		
•	Generate seed bank/grain bank at			
	village level			
•	Coordinating with others			

## CDVO

Activities	Pre Disaster	During	Post
		Disaster	Disast
			er
<ul> <li>Animal population with categories</li> </ul>	<u>م</u>		
<ul> <li>Possible problems related to different</li> </ul>	N		
hazards	$\checkmark$		
Dealer of feeds/fodder	$\checkmark$		
<ul> <li>List of cow sheds</li> </ul>			
<ul> <li>Site camps with volunteers</li> </ul>			
Programme for mass vaccination	, v		
<ul> <li>Trained the taskforce to use of</li> </ul>			
medicine			
<ul> <li>Coordinating with others</li> </ul>		$\checkmark$	

## Executive Engineer (RD/PWD)

Activities	Pre Disaster	During	Post
		Disaster	Disaster
<ul> <li>Identification of weak points</li> </ul>	√,		
<ul> <li>Repair the weak points before hazards</li> </ul>	N		
season	$\checkmark$		
<ul> <li>Stockpiling of building materials</li> </ul>	$\checkmark$		
<ul> <li>List of dealers for building materials</li> </ul>	v		
<ul> <li>Promotion/training of people on</li> </ul>	$\checkmark$		
retrofitting/ resistance building			
<ul> <li>Arrangement of equipment for road</li> </ul>			$\checkmark$
clearance			

Time	Process	Responsible Person
<sup>1</sup> / <sub>2</sub> Yearly ( May & Oct.)	From District to Block	Collector, DEO,ADM,
	followed by GP and	PD-DRDA, Sub-Collector,
	Village	Tahasildar, BDO

#### Schedule for updating plans :

Plans	Updating Time
District Disasters Management Plan	1/2 Yearly ( April & Sep)
Line Departments Disasters Management Plan	1/2 Yearly ( April & Sep)

## **CONTINGENCY PLAN FOR HEAT-WAVE:-2016**

Control Room is functioning in the Collectorate (Telephone No. 06622-220362/1077 toll free) round the clock with effect from 01.04.16 for Heat wave. Control rooms are also functioning in the offices of Sub-Collector/Tehsildars and other District Level Offices.

• All the Sarpanches have been authorized. for opening of *'JALACHHATRA'* at public

places out of grant available with them.

- Executive Engineer, RWSS have been instructed to repair the defunct tube wells of rural areas in a war footing basis and drinking water at scarcity pockets be made available through tankers and mobile vans.
- NAC has decided to open ' JALACHATRA' at strategic location of the urban areas. The Executive Officers of Municipality / NAC are instructed to open JALACHATRA at strategic places.
- N.G.Os are also requested to opening of "JALACHHATRA" at public places.

- C.D.M.O. has been instructed to take all possible steps for arrangement of sufficient lce packs, Medicines ORS and Saline at all P.H.Cs and C.H.Cs of the District. The CDMO has issued specific instruction to all the MOs to remain present in the hospital from 11 AM to 4 PM positively. Blood slide of each Heat wave patient shall be examined. The CDMO in coordination with the DSWO and the CDPOs shall ensure availability of sufficient nos of ORS packets with Angawadi workers.
- District Labour Officer has been instructed to reschedule the Working hour of labourers.
- Timing in Educational Institutions is rescheduled to 6.30 A.M from 10.30 A.M as per guidelines issued by government.
- CDVO has been instructed to take all necessary arrangements for treatment of animals caused due to aftermath of heat wave.

#### **CONTINGENCY PLAN FOR FLOOD:- 2016**

#### FUNCTIONING OF CONTROL ROOM (Paragraph 10 & 47 of ORC)

Control Room is functioning in District Office with telephone No. 06622-220362 & 1077 round the clock with the effect from 1.06.2016 and the same will continue till 30.11.2016. Control Rooms are also functioning in the Offices of the Sub-Collectors/Tahasildars/Block Development Officers and in other District Level Officers.

#### WIRELESS STATION (Paragraph 55 of O.R.C)

All the Police Stations and Out-posts including Forest Dept. offices in the Dist equipped with VHF/HF will transmit the flood /cyclone messages.

#### DEPLOYMENT OF COUNTRY BOATS (Paragraph 55 of ORC )

As per the requirements country boats required to be deployed at different vulnerable and strategic places for eventual relief and rescue operation. Private country boats available locally at different places have to be identified by BDOs to be utilized on hire basis in case of emergency. Sub- collectors and Tahasildars have to make arrangements for deployment of country boats as per the requirement. The Tahasildars and the BDOs shall issue suitable instructions to all the ferry ghat lessee to keep their boats in readiness to be used at the time of emergency in the relief and rescue operation.

#### CRITERIA FOR VULNERABLE POINTS

(1) Embankment at a specified reach/point having less free board i.e. less than 1,20 mtr. in case of Capital Embankment, other Agricultural Embankment -0.90 mtr. in case of Test Relief Embankment.

The river embankments have been divided into readiness and each breach has been kept in charge of an Assistant Engineer/ Junior Engineer.

## RAIN RECORDING AND SUBMISSION OF RAINFALL REPORTS (Paragraph

49 of O.R.C.)

Rain recording stations are available in all the blocks of the district .. The Head Clerks of the Blocks are acting as Rain Recording Officers under the supervision of the respective Block Development Officers.

The rainfall reports from each rain recording station shall be transmitted to the District Control Room daily through V.H.F./Telephone/Messenger.

### DISSEMINATION OF WEATHER REPORTS , FLOOD BULLETIN

#### ETC. (Paragraph 52 OF O.R.C.)

Immediately on receipt of weather warnings and bulletin above high flood from the Metrological Center of the Government of India at Bhubaneshwar or from the Revenue Department/ Special Relief Commissioner, the same shall be communicated to the superintendent of Police.

Executive Engineers of the Water Resources Department, the Sub-Collectors, Executive Officers of U.L.Bs., Tahasildars and Block Development Officer who shall without loss of time disseminate the messages among the people through their respective agencies and caution them so that they will be in readiness to shift to flood shelters or other safer places in the event of high floods. The people, will also be asked to refer to the special weather/flood bulletin of T.V./Radio during such periods.

#### FLOOD PRONE AREA IDENTIFIED.

The block wise the flood prone area has been identified as mentioned below.

Name of Block	Name of GP	Name of Village	Source of Flood.
		Mahadebpara	River IB
	N de un incire a litere	Mohantypara	-do-
	Municipality	Ghasiapara	-do-
		Ranibagicha	-do-
Sadar		Kopsingha	-do-
Sadar, Sundargarh	Lankahuda	Semina	-do-
Sunuaryan		Brahmanipali	-do-
		Lankahuda	-do-
	Kundukela	Kaintara	-do-
	Kundukela	Kainsara	-do-
	Bhasma	Bhasma	-do-
		Kiripsira	-do-
	Nialipali	Kurga	-do-
	·	Khamarbahal	-do-
	Jogimal	Bileigarh	-do-
		Remunda	-do-
		Abankela	-do-
	Remunda	Dambahal	-do-
Tangarpali		Nadisuguda	
		Ergapita.	
	Ujalpur	jhariapali	River Ichha
	Mangaspur	Renda	-do-
	Mangaspar	Ratanpur	-do-
	Ratanpur	Lemlema	-do-
	Ratanpui		-do- -do-
Subdaga	Homirour	Balijori Malidihi	
Subdega	Hamirpur		-do-
		Bhagapali	-do-
	Karamdihi	Katangidihi	-do-
	Rajpur	Kanika	-do-
<u> </u>	5	Dainidihi	-do-
Balisankara	Balisankara	Telijore	-do-
		Ghughar	-do-
	Kusumura	Kusumura	-do-
		Kaintara	-do-
	Karuabahal	Karuabahal	-do-
	Bandhbahal	Kinikibandh	-do-
		Sialijore	-do-
		Bankidihi	-do-
	Bandega	Kantabahal	-do-
Lephripara	Lephripara	Lephripara	-do-
	Giringkela	Satjoria	-do-
	Dumabahal	Beheramal	-do-
	Sarafgarh	Bichhuabahal	-do-
	Chhatenpali	Chhatenpali	-do-
		Didigajharan	-do-
		Bargadmal	-do-
	Sargipali	Sargipali	-do-
		Dhelsara	-do-
		Banjaribar	-do-
		Diamunda	-do-
Kutra	Tarkera	Tarkera	River Sankh
		Udurama	-do-
		Sahudmunda	-do-
Kuarmunda	Salangabahal	Kunmendra	-do-
	Calarigusaria	Sahajbahal	-do-
		Besalbhadi	-do- -do-
		Salangabahal	-do- -do-
	Dalki	Dalki	-do- -do-
	Kumjharia		River Koel
		Besrapara	
	Kacharu	Bijubandh	-do-

Nuagaon	Bagdega	Bankitola	-do-
littagaon		Jalanjhar	-do-
		Tangarpali	-do-
		Kairkela	-do-
	Khuntgaon	Samarta	-do-
	ŭ	Mitkundri	-do-
		Luakera	-do-
Bisra	Bisra	Sukura	River Koel
		Ajaykela	-do-
		Theitheposh	-do-
		Sanbambua	-do-
		Masurikudar	-do-
	Rourkela Municipality	Luakera	-do-
Lathikata	Birkera	Dalakudar	River Brahmani
		Ramjodi	-do-
		Mitkhamjharan	-do-
		Baliam	-do-
		Chandijharan	-do-
		Manko	-do-
		Musapali	-do-
		Gailo	-do-
		Jadakudar	-do-
		Tumkela	-do-
Bonai	Kenaveta	Kantasara	-do-
		Kalosahi	-do-
	Kasada	Tendra	-do-
	Bonaigarh	Gilli	-do-
		Bonaikela	-do-
	Ruguda	Jangra	-do-
Lahunipara	Lahunipara	Tumkela	-do-
		Lahunipara	-do-
		Luthurbeda	-do-
		Kudapada	-do-
		Budheipali	-do-
		dolei	-do-
	Kuliposh	Kuliposh	-do-
		Kenapali	-do-
	Khuntgaon	Khuntgaon	-do-
		Puigaon	-do-
Gurundia	Jarda	Jarda	Sukha Nala
		Kansar	-do-
Koira	Koira	Koira (Basti Area)	Koira Nallah
		Orahury	-do-
	Bimalagarh	Fakirmunda	Kuradhi Nallah
		Bimalagarh	-do-
	Soyamba	Soyamba	Soyamba Nallah
		Mutuhanuman	-do-

#### INTERIOR AREAS (Paragraph 57 of O.R.C.)

To ensure that food grains/foodstuff are available in the interior areas which are likely to become inaccessible during flood, Civil Supplies Officer, Sundargarh has been reported to store adequate amount of rice, Kerosene at the vulnerable pockets of the District. Other dry foods like chuda, mudhi, gur, bread, milk powder and other necessities like candle, match box etc, will be arranged immediately for distribution among the marooned people in the event of high floods or cyclones.

SI. No.	Name of the Block	Name of the GP	Name of the Village
1.	Tangarpali	Tangarpali	Rupabahal
2.	Rajgangpur	Jaraikela	Jaraikela
3.	Kuarmunda	Andali	Kunmendra
			Bhesalbeda
		Salngbahal	Salangbahal
4.	Lathikata	Bad Dalki	Rutukupedi
			Fikuduchundi
5.	Gurundia	Sole	sole
		Jarda	Jarda
		Pankdihi	Pankdihi

There is storage of relief materials like rice-Q.100.00 and kerosene oil 600 ltrs per village in the inaccessible pockets in each G.P. point

#### SELECTION OF FLOOD SHELTERS (Paragraph 60 of O.R.C.)

In the flood prone areas, buildings belonging to Government, educational institutions etc. have been selected for providing immediate shelter to the people on evacuation from the flood-affected areas. In case of an emergency, temporary flood shelters shall also be constructed with bamboos, tarpaulins etc.

#### ORGANISATION OF RELIEF PARTIES FOR RESCUE AND

#### RELIEF OPERATION (Paragraph 60 of O.R.C.)

In the event of floods, it will be necessary to rescue marooned people and distribute emergency relief to the people affected by the calamity. For smooth management of rescue and relief operation, the Sub-Collectors have been instructed

to constitute Relief Parties in advance indicating their area of jurisdiction. The employees of the local Government offices shall be included in such relief parties. NGOs will also be involved in the programmed.

#### ARRANGEMENTS FOR ARMY ASSISTANCE (Paragraph 61 & 69 of O.R.C.)

In case of severe and wide spread calamity, the assistance of army personnel may be necessary for relief and rescue operation. In such contingency, necessary arrangements shall be made to requisition the army to assist the civil authorities through Special Relief Commissioner / Government following the procedure laid down under Paragraph 61 and 69 of the Orissa Relief Code.

## DISTRIBUTION OF DUTIES TO THE OFFICERS AT THE DISTRICT HEAD QUARTERS

Under the direct supervision of Collector assisted by ADM & PD,DRDA centrally coordinates the whole relief and rescue operations.

Immediately on receipt of any natural calamity, from the Radio, News paper, message from the Metrological center/Revenue Department/Special Relief Commissioner or other reports, the Additional District Magistrates in charge of the respective Sub-Division will either proceed or contact the concerned officers and supervise the relief and rescue operation as the case may be.

The following officers at the Headquarters, immediately on receipt of information about any natural calamity will contact the District emergency Control Room and if necessary will attend the following duties:

1.	Collection and diversion of food-stuff and other	Civil Supplies Officer
	relief materials for the affected areas	
2.	Requisition of vehicles	R.T.O/M.V.I
3.	Allocation of duty to vehicles and issue of P.O.L. and payment on advance if required	Emergency Officer
4	Allocation of areas to voluntary organizations for relief operation	A.D.M. /D.I.P.R.O./ D.S.W.O

5.	Collection and compilation of statistics and	District Emergency Officer
	dispatch to proper quarters, control room and	
	allied functions	

Besides, other officers and staff will perform the duties as allocated by their respective officials for emergency duty.

#### DAILY REPORTING OF FLOOD SITUATION (Paragraph 71 of O.R.C)

As per Paragraph 71 of Orissa Relief Code instructions have been separately issued for submission of daily situation report by the Block Development Officer/Tahasildars in the prescribed format through wireless message from the date of occurrence of the flood till after 3 days of the abatement of flood. The VLWs and Extension Officers who will furnish the same to the Block Office by 12 O'clock everyday will collect the required flood information. Besides, other line department officers will also pass on the information relating to their department officers who will also pass on the information relating to their department to the respective Block Development Officers.

The Block Development Officers will compile and transmit the information as per the format of the daily situation report through the nearest police wireless/FAX by 1 P.M. to District Control Room.

#### TRANSPORT

In the event of any Natural Calamity, vehicles may be required for sending the relief parties and relief materials including foodstuff to the affected areas. The Regional Transport Officer will make requisition and provide such vehicles with the help of his enforcement staff as per the requirement.

#### DRINKING WATER (Paragraph 64 OF O.R.C.)

There are altogether 22831 tube wells running at different blocks of this District. EE R.W.S & S, sundargarh have already been requested to repair the defunct tube wells in a war-footing manner. Details of Tube Well position is in Chapter-II.

#### DISPOSAL OF DEAD BODIES (Paragraph 73 of ORC)

The dead bodies of human beings, if any, found in the flood-affected areas in case of high flood, shall ordinarily be handed over to their relatives and friends, if available, for cremation or burial. When there are no claimants for dead bodies, those shall be cremated/buried at the Government cost i.e. Health Department. Chief District Medical Officer, Sundargarh will issue necessary instructions to their officer and staff in the field in this regard.

Similarly, carcasses of cattle and other animals shall be buried by the Animal Resources Development Department. Chief District Veterinary Officer will issue necessary instruction in this regard.

#### ASSESSMENT OF DAMAGE (Paragraph 74 to 77 of O.R.C)

Damage caused by any Natural Calamity to the private and public properties and loss of life are assessed by the Revenue Agency. The Tehasildars are to collect such information with the help of his staff through the local enquiry. The Block Development Officers and the Extension Officers in this wok if necessary will assist them and officers may be specially deputed by the Collector to assist the Tahasildars in this work where there is large-scale damage. This report of damages would be submitted without delay. The other departments will similarly assess their losses and submit reports within the stipulated time.

#### **RESTORATION OF COMMUNICATION AND POWER SUPPLY (Paragraph 86 of ORC)**

In case of high floods, the communication and power supply to the affected areas are usually cut off. The respective departments will take immediate steps for restoration of the communication as well as power supply after abatement of flood.

#### LAW AND ORDER

In case of occurrence of any Natural Calamity, there is chance of law and order problems. Transportation and distribution of relief materials may require police protection.

The Superintendent of Police sundargarh/Rourkela will issue necessary instruction to all Inspectors/IICs/OICs of the District with a direction to maintain law and order in such eventuality and to render necessary assistance to the District/Sub-Divisional authorities for smooth management of relief and rescue operation.

-----